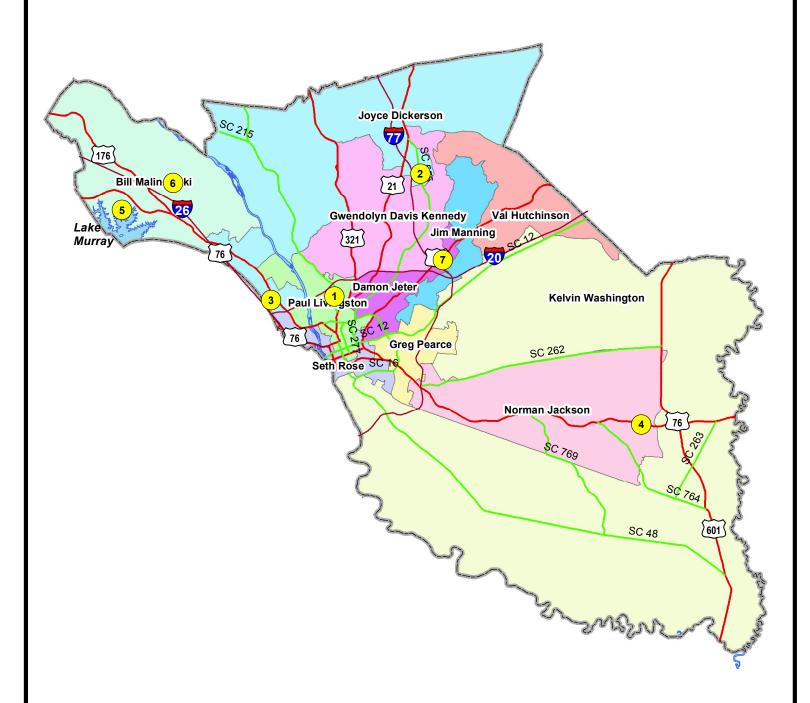
RICHLAND COUNTY PLANNING COMMISSION



March 5, 2012

RICHLAND COUNTY PLANNING COMMISSION MARCH 5, 2012



CASE NO.	APPLICANT	TMS NO.	LOCATION	DISTRICT
1. 12-04 MA	Richland County	09309-03-07/08/09/10	5225, 5229, 5235 & 5239 Ridgeway St.	Livingston
2. 12-10 MA	Irving Spigner	17500-03-10	10320 Farrow Rd.	Dickerson
3. 12-11 MA	William Sease	06012-02-16/17	3120 Lawrence St.	Dickerson
4. 12-12 MA	Gilbert Blizzard/Josh Williamson	035200-09-06/60	11325 Garners Ferry Rd.	Jackson
5. 12-13 MA	Michael Reynolds	01415-02-15/24	1236 Richard Franklin Rd.	Malinowski
6. 12-14 MA	Marion Bouknight	03500-03-08	Old Tamah Rd. & Shady Grove Rd.	Malinowski
7. 12-15 MA	Tanya Boyd	19901-02-28	2400 Alpine Rd.	Jeter

RICHLAND COUNTY PLANNING COMMISSION

Monday, March 5, 2012 Agenda 1:00 PM 2020 Hampton Street 2nd Floor, Council Chambers

STAFF	•	uty Planning Director/Zoning Adm	
		Planning Services N	,
PUBLIC	MEETING CALL TO ORDER	Patrick Palmer, C	hairmar
PUBLIC	NOTICE ANNOUNCEMENT		

PRESENTATION OF MINUTES FOR APPROVAL

January & February 2012 Minutes

ROAD NAMES

SUBDIVISION REVIEW

SD-05-231 Pinnacle Point Ridge @ Lake Carolina Page 1

AGENDA AMENDMENTS

MAP AMENDMENTS

- Case #12-04 MA
 Richland County
 GC to RM-MD (.64 acres)
 5225, 5229, 5235 & 5239 Ridgeway St.
 TMS# 09309-03-07/08/09/10
 Page 3
- Case #12-10 MA Irving Spigner
 HI to GC (2 acres)
 10320 Farrow Rd
 TMS# 17500-03-10(p)
 Page 11

Case #12-11 MA
 William Sease
 RM-HD to GC (.45 acres)
 3120 Lawrence St.
 TMS# 06012-02-16/17
 Page 23

4. Case #12-12 MA Gilbert Blizzard Josh Williamson PDD to RC (2.35 acres) 11325 Garners Ferry Rd. TMS# 35200-09-06/60 Page 37

Case #12-13 MA
 Michael Reynolds
 RU to RS-E (1.99 acres)
 1236 Richard Franklin Rd.
 TMS# 01415-02-15/24
 Page 45

Case #12-14 MA
 Marion Bouknight
 Lee Blythe
 RU to RS-MD (29.61 acres)
 Old Tamah Rd. & Shady Grove Rd.
 TMS# 03500-04-08(p) & 03500-04-24(p)
 Page 51

7. Case #12-15 MA
Tanya Boyd
RS-LD to GC (.34 acres)
2400 Alpine Rd.
TMS# 19901-02-28
Page 57

TEXT AMENDMENTS

1. AN ORDINANCE AMENDING THE RICHLAND COUNTY CODE OF ORDINANCES, CHAPTER 26, LAND DEVELOPMENT; ARTICLE VII, GENERAL DEVELOPMENT, SITE, AND PERFORMANCE STANDARDS; SECTION 26-175, ACCESS; SO AS TO DELETE THE REQUIREMENT OF AN ENCROACHMENT PERMIT.

Initiated by Planning Staff

Page 71

OTHER BUSINESS

- 1. AN ORDINANCE AMENDING THE RICHLAND COUNTY CODE OF ORDINANCES, CHAPTER 26, LAND DEVELOPMENT; ARTICLE VII, GENERAL DEVELOPMENT, SITE, AND PERFORMANCE STANDARDS; SECTION 26-179, PEDESTRIAN, BICYCLE, AND TRANSIT AMENITIES; SUBSECTION (A), SIDEWALKS AND OTHER PEDESTRIAN AMENITIES; PARAGRAPH (4), EXEMPTIONS; SO AS TO ADD THE PUBLIC WORKS DEPARTMENT AS AN ENTITY THAT CAN DENY SIDEWALKS WITHIN THEIR RIGHT-OF-WAY. Initiated by Planning Staff Page 75
- 2. AN ORDINANCE AMENDING THE RICHLAND COUNTY CODE OF ORDINANCES, CHAPTER 26, LAND DEVELOPMENT; ARTICLE VII, GENERAL DEVELOPMENT, SITE, AND PERFORMANCE STANDARDS; SECTION 26-177, LIGHTING STANDARDS; SUBSECTION (B), STANDARDS; PARAGRAPH (1), REQUIREMENTS FOR ALL ZONING CATEGORIES AND APPLICATIONS; SUBPARAGRAPH H.; SO AS TO ALLOW BLACK POLES. Initiated by Planning Staff Page 77
- 3. AN ORDINANCE AMENDING THE RICHLAND COUNTY CODE OF ORDINANCES, CHAPTER 26, LAND DEVELOPMENT; ARTICLE V, ZONING DISTRICTS AND DISTRICT STANDARDS; SECTION 26-99, M-1 LIGHT INDUSTRIAL DISTRICT; SUBSECTION (C), DEVELOPMENT STANDARDS; PARAGRAPH (7), PARKING/LOADING STANDARDS; SO AS TO ALLOW PARKING WITHIN THE REQUIRED SETBACKS. Initiated by Planning Staff Page 79
- 4. AN ORDINANCE AMENDING THE RICHLAND COUNTY CODE OF ORDINANCES, CHAPTER 26, LAND DEVELOPMENT; ARTICLE V, ZONING DISTRICTS AND DISTRICT STANDARDS; SECTION 26-141, TABLE OF PERMITTED USES, PERMITTED USES WITH SPECIAL REQUIREMENTS, AND SPECIAL EXCEPTIONS; "RESIDENTIAL USES" OF TABLE 26-V-2.; AND ARTICLE VI, SUPPLEMENTAL USE STANDARDS; SECTION 26-151, PERMITTED USES WITH SPECIAL REQUIREMENTS; SO AS TO PERMIT "RADIO, TELEVISION, AND OTHER SIMILAR TRANSMITTING TOWERS" IN THE M-1 (LIGHT INDUSTRIAL DISTRICT), AS A SPECIAL EXCEPTION RATHER THAN WITH SPECIAL REQUIREMENTS. Initiated by Planning Staff Page 81
- 5. AN ORDINANCE AMENDING THE RICHLAND COUNTY CODE OF ORDINANCES, CHAPTER 26, LAND DEVELOPMENT; ARTICLE VI, SUPPLEMENTAL USE STANDARDS; SECTION 26-151, PERMITTED USES WITH SPECIAL REQUIREMENTS; SUBSECTION (C), STANDARDS; PARAGRAPH (68), SWIMMING POOLS; SO AS TO REQUIRE SWIMMING POOLS TO BE PROTECTED BY A BARRIER THAT COMPLIES WITH THE INTERNATIONAL BUILDING CODE.

Initiated by Planning Staff

Page 87

- 6. ESTABLISH A DATE FOR THE ROUNDTABLE WORK SESSION
 - March 8, 2012 at 2:00 or March 15, 2012

COUNTY COUNCIL REPORT OF ACTION

ADJOURNMENT

Richland County Planning & Development Services Department—Staff Report



Pinnacle Ridge at Lake Carolina—Commercial District

Project Number: SD-05-231

Applicant: Lake Carolina Development, LLC

Location: Within Lake Carolina community, adjacent to Hardscrabble Road

TMS#: 23200-01-20

Zoning: PDD (Planned Development District)

Description of project: Applicant is proposing two new roads and an alley off Leighbrooke Drive in Pinnacle Ridge subdivision in Lake Carolina. The new roads will provide access to eight commercial lots. A buffer is proposed to provide screening to the existing single-family lots within Pinnacle Ridge. Several of the proposed lots back up to the existing buffer area at the entrance to Lake Carolina, and others back up to Hardscrabble Road. The General Development Plan approved for the Lake Carolina PDD (formerly Rice Creek Plantation) designates 10.3 acres of commercial use for the parcel of land abutting Hardscrabble Road.

tipe confire that I must instructed be The Access implement and filled for a surprised as a first of the constant of the filled for a constant of the filled for the constant of the

1



Richland County Planning & Development Services Department

Map Amendment Staff Report

PC MEETING DATE: March 5, 2012 RC PROJECT: 12-04 MA

APPLICANT: Richland County Council

PROPERTY OWNER: James E & Geneva S. Pugh, Jessie Bookhart, Timely

Properties LLC, Celia Martin Boykin

LOCATION: 5225, 5229, 5235 and 5239 Ridgeway Street

TAX MAP NUMBER: 09309-03-07, 08, 09 and 10

ACREAGE: .64 acres (total)

EXISTING ZONING: GC
PROPOSED ZONING: RM-MD

PC SIGN POSTING: February 17, 2012

Staff Recommendation

Approval

Background /Zoning History

The current zoning, General Commercial District (GC), reflects the original zoning as adopted September 7, 1977. The parcels contain two hundred and ninety one (291) feet of frontage along Monticello Road and three hundred and twenty one (321) feet of frontage along Ridgeway Street. The southern parcel contains fifty (50) feet of frontage along Lewis Street.

Otherwise, the following zoning activity has taken place in the general vicinity:

- A special exception for the construction of a community center and daycare facility in a Residential Multifamily Medium Density District (RM-MD) was approved for parcels R09310-07-03, 04, 05,12, and 13 under 03-46SE (February 5, 2003) located north of the subject parcels along Ridgeway Street.
- Northeast of the subject parcels along Ridgeway Street parcels 09310-05-17, 18, 19, 21, and 22 were rezoned from Residential Multifamily Medium Density District (RM-MD) to Office and Institutional District (OI) in May 2011 (Ordinance No. 020-11HR).
- North of the subject parcel is a General Commercial District (GC) parcel, 09309-03-02A, which was rezoned from RG-1 in April of 2004 under case number 93-050M (Ordinance No. 028-94HR).

Summary

The RM-MD District is intended to permit a full range of low to medium density multi-family housing types, along with single-family detached and zero lot line housing units. Non-residential development that is normally required to provide for the basic elements of a bal anced and attractive residential area is also permitted. The district is intended to provide a transitional area between high density areas and to permit medium density multi-family development in areas where existing conditions make higher density development inappropriate.

No minimum lot area, except as determined by DHEC. Maximum density standard: no more than eight dwelling units per acre.

- The gross density for this site is approximately: 5 dwelling units
- The net density for this site is approximately: 3 dwelling units

Direction	Existing Zoning	Use
North:	GC/RM-MD	Garage and body shop/Residential
South:	GC	Residential
East:	RM-MD	Residential
West:	GC/GC	Vacant structure/Residential

Plans & Policies

The <u>2009 Richland County Comprehensive Plan "Future Land Use Map"</u> designates this area as **Urban** in the **Beltway Planning Area**.

Beltway Area

<u>Objective</u>: Residential areas should contain eight or more dwelling units per acre and a re encouraged to contain a mix of residential, commercial, and civic land uses.

<u>Compliance</u>: The proposed zoning district would permit eight dwelling units per acre and would therefore be in compliance with the recommendations of the Comprehensive Plan.

Ridgewood Community Revitalization Master Plan

The subject parcels are part of the Ridgewood Community Revitalization Master Plan completed in August 2004 by the Community Development Department. The Ridgewood Community Revitalization Master Plan analyzed the existing conditions and identified measures to help improve the community. These recommendations include seeking alternative funding sources, increasing home ownership, adding community signage, and installing additional street lighting.

Traffic Impact

The 2010 SCDOT traffic count (Station # 247) located north of the subject parcel on Monticello Road identifies 11,500 Average Daily Trips (ADT's). Monticello Road is classified as a four lane undivided Principal Arterial, maintained by SCDOT with a design capacity of 29,200 ADT's. Monticello Road is currently operating at Level of Service (LOS) "A".

There are no planned or programmed improvements for this section of Monticello Road.

Conclusion

The rezoning request contains two (2) brick and two QD clapboard, wooden-sided residential structures, two (2) of which are derelict or abandoned. The subject properties are relatively flat, are elevated ten-to-fifteen (10-15) feet above the Monticello Road frontage. The surrounding area is characterized by residential parcels and commercial uses. The four (4) subject parcels combined add up to a total of .64 acres. The subject parcels are split in zoning between General Commercial District (GC) and Residential Multi-family Medium Density District (RM-MD). The western portion of the parcels are zoned General Commercial District (GC) and the eastern portion are zoned Residential Multi-family Medium Density District (RM-MD). The split zoning prevents potential redevelopment of the parcels because of the required setbacks between the zoning districts. The relative size and configuration of the parcels limits the placement of any new structures.

The subject parcels are part of the Ridgewood Community Revitalization Master Plan completed in August 2004 by the Community Development Department. The Ridgewood Community Revitalization Master Plan was divided into five sub-groups: Ridgewood Neighborhood Residential Areas, Neighborhood Retail Corridor, Business Corridor, Neighborhood Gateway and Ridgewood Community Park. The residential areas are comprised of all areas of residential population in the general vicinity of Knightner Road, Ridgedale Street, Ridgewood Avenue and Woodbrier Street. The subject parcels are identified as residential areas on the land use map within the master plan. Planning along with the Community Development staff reviewed the master plan and determined the rezoning request is consistent with the Ridgewood Community Master Plan.

The subject parcels are located within the boundaries of School District One. Eau Claire High School is located one thousand five hundred and sixty three feet (1,563) south of the subject parcels. The Eau Claire fire station (number 13) is located .83 miles south of the subject parcel on North Main Street. Two fire hydrants are located along Ridgeway Street and there is one located north of the subject properties on the east side of Monticello Road. The proposed map amendment would not negatively impact public services or traffic. Water and sewer is provided by the City of Columbia.

This application is the result of a "Request of Action" (ROA) and motion approved by County Council on February 7, 2012 proposing pro-active zoning in this area in an effort to assist with the revitalization efforts underway by the Community Development Department. Consequently, based upon the recommendation of the Comprehensive Plan, the Ridgewood Master Plan along with the $^{\uparrow}\phi\tilde{a}$ \dot{a} *Ázoning and land uses in the vicinity, planning staff can support the reqË uestÁand recommends **Approval** of this map amendment.

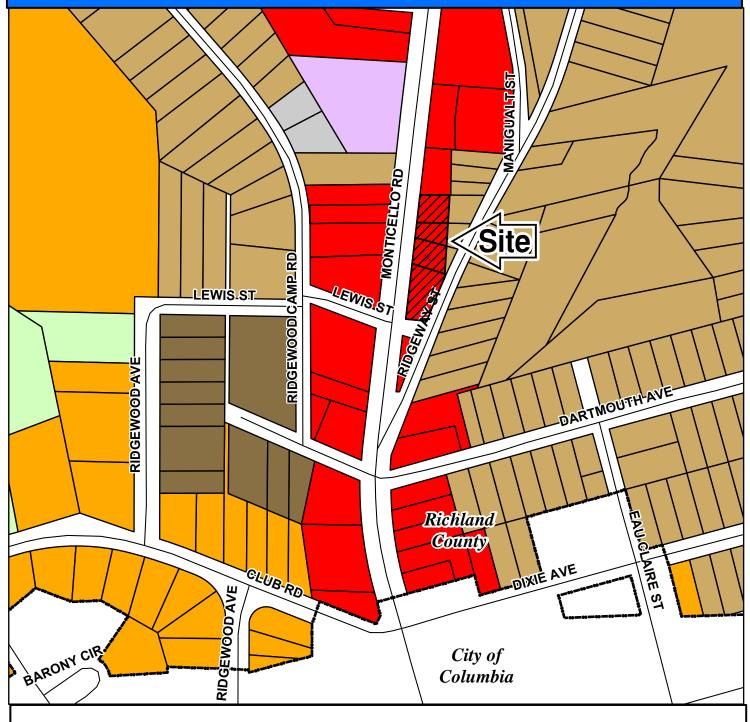
Zoning Public Hearing Date

March 27, 2012

The zoning change from GC (General Commercial) to RM-HD (Residential Multi-Family High Density) would permit the introduction of the following uses which were not allowed previously in the original zoning

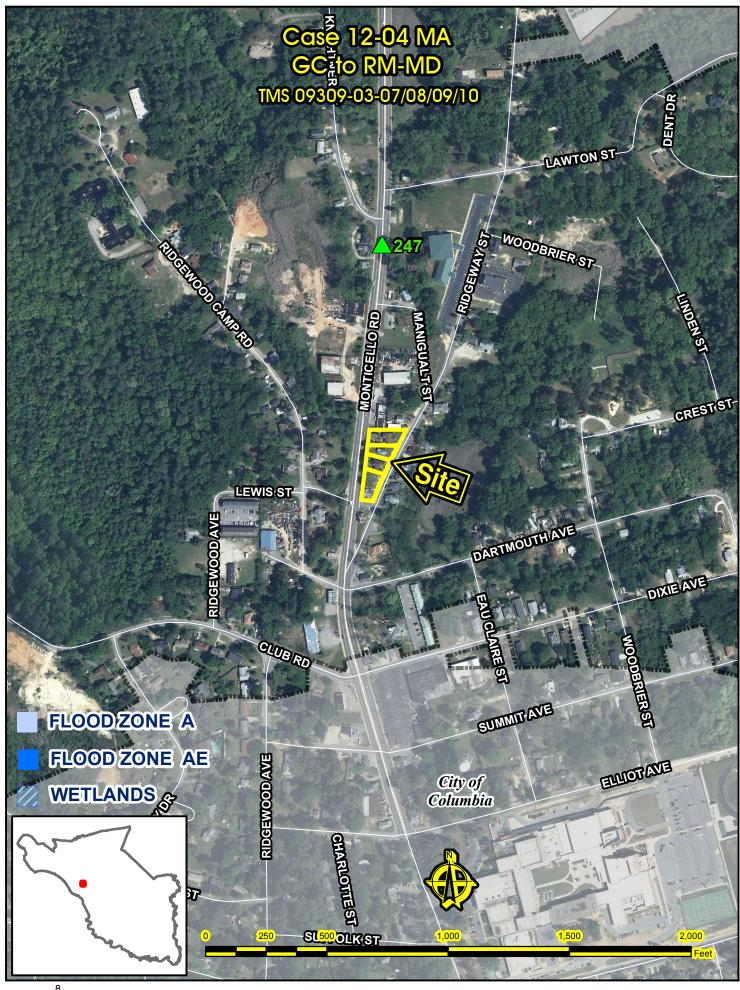
USE TYPES	RM- MD
Accessory Dwellings	P
Single-Family, Detached	P
Single-Family, Zero Lot Line, Parallel	SR
Two-Family	P
Group Homes (9 or Less)	SR
Orphanages	SE





ZONING CLASSIFICATIONS





CASE 12-04 MA From GC to RM-MD

TMS# 09309-03-07, 08, 09, 10

Ridgeway Street







Richland County Planning & Development Services Department

Map Amendment Staff Report

PC MEETING DATE: March 5, 2012
RC PROJECT: 12-10 MA
APPLICANT: Katie Bolden
PROPERTY OWNER: Irving Spigner Jr.

LOCATION: 10320 Farrow Road

TAX MAP NUMBER: 17500-03-10 (p)

ACREAGE: 2 acres EXISTING ZONING: HI

PROPOSED ZONING: GC

PC SIGN POSTING: February 17, 2012

Staff Recommendation

Approval

Background /Zoning History

The current zoning, Heavy Industrial District (HI), reflects the original zoning as adopted September 7, 1977.

The parcels contain one hundred and twenty four (124) feet of frontage along Farrow Road.

Summary

The General Commercial (GC) District is intended to accommodate a variety of commercial and nonresidential uses characterized primarily by retail, office, and service establishments oriented primarily to major traffic arteries or extensive areas of predominantly commercial usage.

No minimum lot area, except as required by DHEC. The maximum allowed density for residential uses is sixteen (16) dwelling units per acre.

- The gross density for this site is approximately: 32 dwelling units
- The <u>net density</u> for this site is approximately: 25 dwelling units

Direction	Existing Zoning	Use
North:	HI	Hudson's Motel
South:	HI/HI	Body shop/Cemetery
East:	PDD	Railroad and Brookhaven Subdivision
West:	GC	Multifamily Residential

Plans & Policies

The <u>2009 Richland County Comprehensive Plan "Future Land Use Map"</u> designates this area as **Suburban** in the **North East Planning Area**.

Suburban Area

<u>Objective</u>: Commercial/Office activities should be located at traffic junctions or areas where existing commercial and office uses are located. These uses should not encroach on established residential areas.

<u>Compliance</u>: The site is located near the intersection of Farrow Road and Marthan Road and there are existing commercial uses in the immediate area. The residential development to the east is separated from the subject parcel by the Norfolk Southern rail road tracks.

Traffic Impact

The 2010 SCDOT traffic count (Station # 285) located south of the subject parcel on Farrow Road identifies 7,700 Average Daily Trips (ADT's). Farrow Road is classified as a two lane undivided Collector, maintained by SCDOT with a design capacity of 8,600 ADT's. Farrow Road is currently operating at Level of Service (LOS) "C".

There are no planned or programmed improvements for this section of Farrow Road.

Conclusion

The subject parcel is developed and contains an existing glass-fronted, CMU block, multi-tenant, commercially-designed structure. A residential structure is located on the rear of the subject parcel. The site has little slope, little vegetation, is mostly cleared and is part of a larger property. The parcel is contiguous to an existing hotel to the north, a body shop and cemetery to the south and located to the west of the parcel is a multifamily residential structure currently zoned GC. The PDD to the east is part of a residential subdivision and is separated from the request by the Norfolk Southern rail road. Southwest of the parcel is a strip development, zoned General Commercial District (GC), that contains a barber shop, liquor store, and seafood restaurant.

The General Commercial District (GC) permits certain uses outright, such as residential, recreational, institutional, educational, civic, business and pr ofessional services, wholesale trade, transportation, information, warehousing, utilities, and retail trade and food services.

The subject parcel is within the boundaries of School District Two. Longleaf Middle School is located .55 miles southeast of the southern parcel. Sandlapper Elementary School is located 1.2 miles southeast of the subject parcel. Water and sewer service would be provided by the City of Columbia. There is a fire hydrant located 550 feet north of the subject parcel on Farrow Road. The Killian fire station (station number 27) is located on Farrow Road, approximately 1.43 miles south of the subject parcel.

Based upon the mixture of non-residential zoning classifications in the vicinity, the availability of water and s ewer services, as well as the compatibility to the Comprehensive Plan recommendation for commercial uses, staff is of the opinion that the proposed map amendment would not negatively impact public services and can support the rezoning request.

In summary, staff is of the opinion that the proposed zoning map amendment is in compliance with the Comprehensive Plan and as such the planning staff recommends **Approval** of this map amendment.

Zoning Public Hearing Date

March 27, 2012

The zoning change from HI (Heavy Industrial) to GC (General Commercial) would permit the introduction of the following uses which were not allowed previously in the original zoning

YIGH WYDEG	GC
USE TYPES	
Residential Uses	
Common Area Recreation and Service	P
Facilities	CD.
Continued Care Retirement Communities	SR
Dormitories	SE
Multi-Family, Not Otherwise Listed	P
Single-Family, Zero Lot Line, Common	SR
Fraternity and Sorority Houses	P
Group Homes (10 or More)	SE
Rooming and Boarding Houses	P
Special Congregate Facilities	SE
Accessory Uses and Structures	
Home Occupations	SR
Swimming Pools	SR
Yard Sales	SR
Recreational Uses	
Amusement or Water Parks, Fairgrounds	SR
Amusement Arcades	P
Athletic Fields	P
Batting Cages	SR
Billiard Parlors	P
Bowling Centers	P
Clubs or Lodges (Ord No.054-08HR; 9-	P
16-08) Country Clubs with Golf Courses	SR
Country Clubs with Golf Courses Dance Studios and Schools	P P
Golf Courses	
	SR
Golf Courses, Miniature Golf Driving Ranges (Freestanding)	P
	SR
Marinas and Boat Ramps Martial Arts Instructional Schools	P
Martial Arts Instructional Schools	P
Physical Fitness Centers	P
Skating Rinks	P
Swim and Tennis Clubs	P
Swimming Pools	SR
Institutional, Educational and Civic	
<u>Uses</u>	

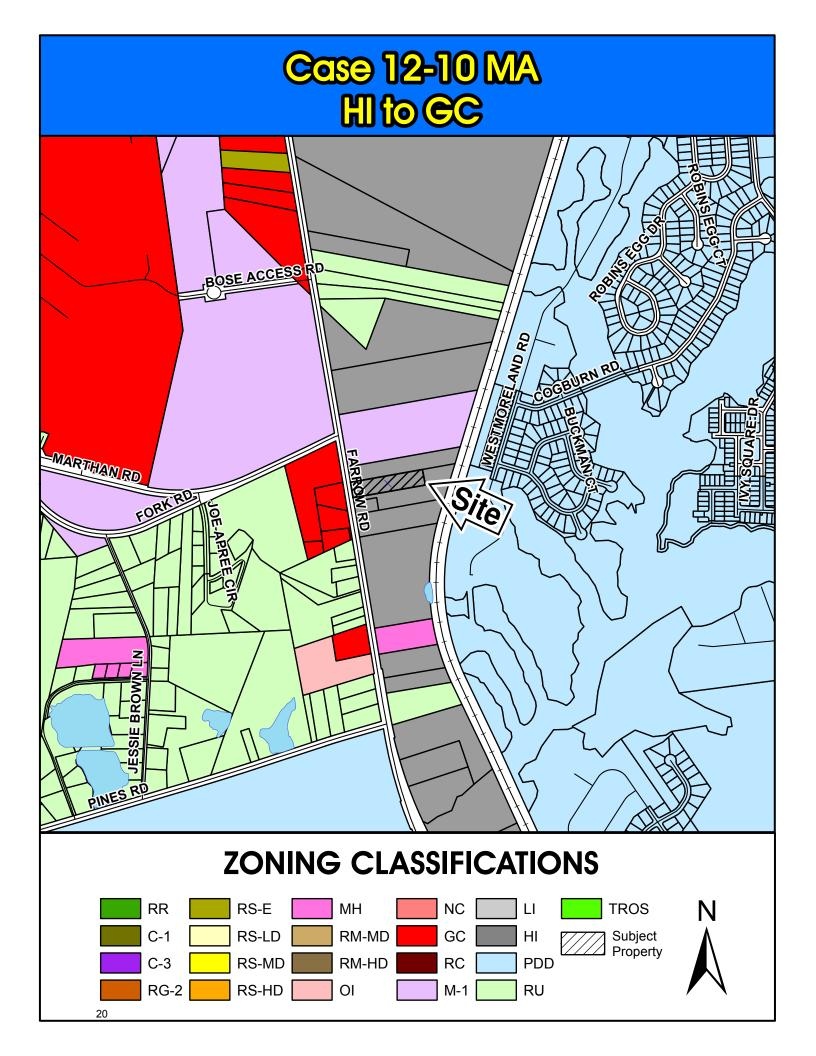
Ambulance Services, Transport	P
Animal Shelters	SR
Auditoriums, Coliseums, Stadiums	Р
Colleges and Universities	P
Community Food Services	P
Courts	P
Day Care, Adult, Home Occupation (5 or	SR
Fewer) (Ord. 008-09HR; 2-17-09)	
Day Care Centers, Adult (Ord. 008-09HR;	SR
2-17-09)	
Day Care, Child, Family Day Care,	SR
Home Occupation (5 or Fewer) (Ord	
No. 054-08HR; 9-16-08; (Ord. 008-	
09HR; 2-17-09)	
Day Care, Child, Licensed Center (Ord.	SR
008-09HR; 2-17-09)	
Government Offices	P
Hospitals	P
Individual and Family Services, Not	P
Otherwise Listed	
Libraries	P
Museums and Galleries	P
Nursing and Convalescent Homes	P
Postal Service Processing & Distribution	P
Schools, Administrative Facilities	P
Schools, Business, Computer and	P
Management Training	
Schools, Fine Arts Instruction	P
Schools, Junior Colleges	P
Schools, Including Public and Private,	P
Having a Curriculum Similar to	
Those Given in Public Schools)	
Schools, Technical and Trade (Except	P
Truck Driving)	
Zoos and Botanical Gardens	SR
Business, Professional and Personal	
<u>Services</u>	
Accounting, Tax Preparation,	P
Bookeeping, and Payroll Services	_
Advertising, Public Relations, and	P
Related Agencies	_
Banks, Finance, and Insurance Offices	P
Barber Shops, Beauty Salons, and	P
Related Services	

Bed and Breakfast Homes/Inns (Ord. 020-	SR
10HR; 5-4-10) Body Piercing Facilities	SR
Clothing Alterations/Repairs; Footwear	P
Repairs Repairs	1
Employment Services	P
Engineering, Architectural, and Related Services	P
Exterminating and Pest Control Services	P
Funeral Homes and Services	P
Hotels and Motels	P
Kennels	SR
Landscape and Horticultural Services	P
Laundromats, Coin Operated	P
Legal Services (Law Offices, Etc.)	P
Locksmith Shops	P
Management, Scientific, and Technical Consulting Services	P
Massage Therapists	P
Medical/Health Care Offices	P
Medical, Dental, or Related Laboratories	P
Motion Picture Production/Sound Recording	Р
Office Administrative and Support Services, Not Otherwise Listed	P
Pet Care Services (Excluding Veterinary Offices and Kennels)	P
Photography Studios	P
Picture Framing Shops	P
Professional, Scientific, and Technical Services, Not Otherwise Listed	P
Real Estate and Leasing Offices	P
Repair and Maintenance Services, Home and Garden Equipment	P
Repair and Maintenance Services, Personal and Household Goods	P
Repair and Maintenance Services, Television, Radio, or Other Consumer Electronics	P
Security and Related Services	P
Tanning Salons	P
Tattoo Facilities (Ord 010-07HR; 2-20-07) and (Ord No. 054-08HR; 9-16-08)	P

Taxidermists	P
Theaters, Live Performances	P
Theaters, Motion Picture, Other Than	P
Drive-Ins	
Theaters, Motion Picture, Drive-Ins	SE
Travel Agencies (without Tour Buses	P
or Other Vehicles)	
Traveler Accommodations, Not	P
Otherwise Listed	
Veterinary Services (Non-Livestock,	P
May Include Totally Enclosed Kennels	
Operated in Connection with Veterinary	
Services)	D
Watch and Jewelry Repair Shops	P
Weight Reducing Centers	P
Retail Trade and Food Services	D
Antique Stores (See Also Used	P
Merchandise Shops and Pawn Shops)	D
Appliance Stores	P
Art Dealers	P
Arts and Crafts Supply Stores	P
Auction Houses	P
Automotive Parts and Accessories Stores	P
Bakeries, Retail	P
Bars and Other Drinking Places	SR
Bicycle Sales and Repair	P
Boat and RV Dealers, New and Used	P
Book, Periodical, and Music Stores	P
Camera and Photographic Sales and	P
Service	
Candle Shops	P
Candy Stores (Confectionery, Nuts, Etc.)	P
Caterers, No On Site Consumption	P
Clothing, Shoe, and Accessories Stores	P
Coin, Stamp, or Similar Collectibles	P
Shops	
Computer and Software Stores	P
Cosmetics, Beauty Supplies, and	P
Perfume Stores	
Department, Variety or General	P
Merchandise Stores	
Direct Selling Establishments, Not	P
Otherwise Listed	
Drugstores, Pharmacies, with Drive-Thru	P
	<u> </u>

Drugstores, Pharmacies, without Drive- Thru	P
Fabric and Piece Goods Stores	P
Flea Markets, Indoor	P
Flea Markets, Outdoor	P
Floor Covering Stores	P
Florists	P
Food Service Contractors	P
Food Stores, Specialty, Not Otherwise Listed	P
Formal Wear and Costume Rental	P
Fruit and Vegetable Markets	P
Furniture and Home Furnishings	P
Garden Centers, Farm Supplies, or Retail Nurseries	P
Gift, Novelty, Souvenir, or Card Shops	P
Grocery/Food Stores (Not Including Convenience Stores)	P
Hardware Stores	P
Health and Personal Care Stores, Not Otherwise Listed	P
Hobby, Toy, and Game Stores	P
Home Centers	P
Home Furnishing Stores, Not Otherwise Listed	P
Jewelry, Luggage, and Leather Goods (May Include Repair)	P
Liquor Stores	P
Manufactured Home Sales	SR
Meat Markets	P
Miscellaneous Retail Sales – Where Not Listed Elsewhere, and Where All Sales and Services are Conducted within an	Р
Enclosed Building Motor Vehicle Sales – Car and Truck –	P
New and Used	1
Motorcycle Dealers, New and Used	P
Musical Instrument and Supplies Stores (May Include Instrument Repair)	P
News Dealers and Newsstands	P
Office Supplies and Stationery Stores	P

Optical Goods Stores	P		
Outdoor Power Equipment Stores	P		
Paint, Wallpaper, and Window Treatment	P		
Sales			
Pawnshops	P		
Pet and Pet Supplies Stores	P		
Record, Video Tape, and Disc Stores	P		
Restaurants, Cafeterias	P		
Restaurants, Full Service (Dine-In Only)	P		
Restaurants, Limited Service (Delivery,	P		
Carry Out)			
Restaurants, Limited Service (Drive-	P		
Thru)			
Restaurants, Snack and Nonalcoholic	P		
Beverage Stores			
Service Stations, Gasoline	P		
Sporting Goods Stores	P		
Television, Radio or Electronic Sales	P		
Tire Sales	P		
Tobacco Stores	P		
Used Merchandise Stores	P		
Video Tape and Disc Rental	P		
Warehouse Clubs and Superstores	P		
Wholesale Trade			
Paper and Paper Products	P		
Transportation, Information,			
Warehousing, Waste Management, and			
<u>Utilities</u>			
Buildings, High Rise, 4 or 5 Stories	SR		
Buildings, High Rise, 6 or More Stories	SE		






CASE 12-10 MA From HI to GC

TMS# 17500-03-10

Farrow Road







Richland County Planning & Development Services Department

Map Amendment Staff Report

PC MEETING DATE: March 5, 2012 RC PROJECT: 12-11 MA APPLICANT: William Sease

PROPERTY OWNER: William and Mary Sease

LOCATION: 3120 Lawrence Street

TAX MAP NUMBER: 06012-02-16 and 17

ACREAGE: .45 acres
EXISTING ZONING: RM-HD
PROPOSED ZONING: GC

PC SIGN POSTING: February 17, 2012

Staff Recommendation

Disapproval

Background /Zoning History

The current zoning, Residential Multi-family High Density District (RM-HD), reflects the original zoning as adopted September 7, 1977.

The parcels contain one hundred and twenty five (125) feet of frontage along Lawrence Street.

Summary

The General Commercial (GC) District is intended to accommodate a variety of commercial and nonresidential uses characterized primarily by retail, office, and service establishments oriented primarily to major traffic arteries or extensive areas of predominantly commercial usage.

No minimum lot area, except as required by DHEC. The maximum allowed density for residential uses is sixteen (16) dwelling units per acre.

- The gross density for this site is approximately: 3 dwelling units
- The net density for this site is approximately: 2 dwelling units

Direction	Existing Zoning	Use
North:	OI	Residence
South:	OI	Dentist Office
East:	GC	Undeveloped
West:	OI	Vacant Business and Undeveloped

Plans & Policies

The <u>2009 Richland County Comprehensive Plan "Future Land Use Map"</u> designates this area as **Suburban** in the **North West Planning Area**.

Suburban Area

<u>Objective</u>: Commercial/Office activities should be located at traffic junctions or areas where existing commercial and office uses are located. These uses should not encroach on established residential areas.

<u>Non-Compliance</u>: The proposed General Commercial District (GC) is not located at a traffic junction and is encroaching upon the residences located on Lawrence Street and Lynn Street.

Traffic Impact

The 2010 SCDOT traffic count (Station # 487) located south of the subject parcel on Saint Andrews Road identifies 18,100 Average Daily Trips (ADT's). Saint Andrews Road is classified as a five lane undivided Collector, maintained by SCDOT with a design capacity of 19,600 ADT's. Saint Andrews Road is currently operating at Level of Service (LOS) "C".

There are no planned or programmed improvements for this section of Saint Andrews Road.

Conclusion

The request is made up of two parcels, the northernmost of which is undeveloped and wooded. The southern parcel contains an existing split-level, brick residence, and a moderate slope to a creek along the northern property boundary. East of the subject parcels is an undeveloped large-lot General Commercial District (GC) parcel. North of the subject parcels is a residence and west is a vacant business and an undeveloped parcel. The north side of Lynn Street is residential in nature with single family and multifamily dwelling units. The subject parcels and parcels north of the site on Lawrence Street are residential. The GC District permits certain uses outright, such as residential, recreational, institutional, educational, civic, business and professional services, wholesale trade, transportation, information, warehousing, utilities, and retail trade and food services.

The subject parcels are within the boundaries of School District One. W.S. Sandal Elementary School is located .57 miles southeast of the subject parcels. Pine Grove Elementary School is located 0.69 miles north of the subject parcels. Columbia High School is located 0.9 miles east of the subject parcels.

Water and sewer service would be provided by the City of Columbia. There are fire hydrants located along Saint Andrews Road. The Saint Andrews fire station (station number 6) is located on Briargate Circle, approximately .89 miles southeast of the subject parcels. The proposed map amendment would not negatively impact public services.

In summary, the staff is of the opinion that rezoning this parcel to GC would set a precedent for the rezoning of additional parcels in the vicinity and serve to the detriment of the established residential character of this area. Lawrence Street is a residential service street with a narrow right-of-way, intended to serve the needs of residential development. Although the subject property is surrounded by non-residential zoning, the majority of which is Office and Institutional District (OI) there also exists many parcels undeveloped GC zoned parcels in the vicinity. The addition of GC zoning in this area would be premature and inappropriate at this time. For these

reasons, along with the lack of compliance with the Comprehensive Plan, staff cannot support the request and as such, recommends **Disapproval** of this map amendment.

Zoning Public Hearing Date

March 27, 2012

The zoning change from RM-HD (Residential Multi-Family High Density to General Commercial (GC) would permit the introduction of the following uses which were not allowed previously in the original zoning

Amusement Arcades Batting Cages Billiard Parlors Bowling Centers Clubs or Lodges (Ord No.054-08HR; 9-16-08) Dance Studios and Schools Go-Cart, Motorcycle and Similar Small Vehicle Tracks Golf Courses Golf Courses, Miniature Golf Driving Ranges (Freestanding) Marinas and Boat Ramps	R P P R R P R R
Amusement or Water Parks, Fairgrounds Amusement Arcades Batting Cages Billiard Parlors Bowling Centers Clubs or Lodges (Ord No.054-08HR; 9-16-08) Dance Studios and Schools Go-Cart, Motorcycle and Similar Small Vehicle Tracks Golf Courses Golf Courses, Miniature Golf Driving Ranges (Freestanding) Marinas and Boat Ramps	R P P R R
Amusement Arcades Batting Cages Billiard Parlors Bowling Centers Clubs or Lodges (Ord No.054-08HR; 9-16-08) Dance Studios and Schools Go-Cart, Motorcycle and Similar Small Vehicle Tracks Golf Courses Golf Courses, Miniature Golf Driving Ranges (Freestanding) Marinas and Boat Ramps	R P P R R
Billiard Parlors Bowling Centers Clubs or Lodges (Ord No.054-08HR; 9-16-08) Dance Studios and Schools Go-Cart, Motorcycle and Similar Small Vehicle Tracks Golf Courses Golf Courses, Miniature Golf Driving Ranges (Freestanding) Marinas and Boat Ramps	R R
Billiard Parlors Bowling Centers Clubs or Lodges (Ord No.054-08HR; 9-16-08) Dance Studios and Schools Go-Cart, Motorcycle and Similar Small Vehicle Tracks Golf Courses Golf Courses, Miniature Golf Driving Ranges (Freestanding) Marinas and Boat Ramps	R R
Clubs or Lodges (Ord No.054-08HR; 9- 16-08) Dance Studios and Schools Go-Cart, Motorcycle and Similar Small Vehicle Tracks Golf Courses Golf Courses, Miniature Golf Driving Ranges (Freestanding) Marinas and Boat Ramps	R R R
Dance Studios and Schools Go-Cart, Motorcycle and Similar Small Vehicle Tracks Golf Courses Golf Courses, Miniature Golf Driving Ranges (Freestanding) Marinas and Boat Ramps	R R R
Dance Studios and Schools Go-Cart, Motorcycle and Similar Small Vehicle Tracks Golf Courses Golf Courses, Miniature Golf Driving Ranges (Freestanding) Marinas and Boat Ramps	R R P
Go-Cart, Motorcycle and Similar Small Vehicle Tracks Golf Courses Golf Courses, Miniature Golf Driving Ranges (Freestanding) Marinas and Boat Ramps	R R P
Vehicle Tracks Golf Courses Golf Courses, Miniature Golf Driving Ranges (Freestanding) Marinas and Boat Ramps Fig. 19 Marinas Ranges Here of the standing of the standi	R P R
Golf Courses Golf Courses, Miniature Golf Driving Ranges (Freestanding) Marinas and Boat Ramps State of the State of St	R
Golf Courses, Miniature Golf Driving Ranges (Freestanding) Marinas and Boat Ramps H	R
Golf Driving Ranges (Freestanding) Marinas and Boat Ramps I	R
Marinas and Boat Ramps I	
)
Martial Arts Instructional Schools F)
Physical Fitness Centers I)
Shooting Ranges, Indoor)
Skating Rinks I)
Institutional, Educational and Civic	
Uses	
Ambulance Services, Transport F	
	R
)
Cemeteries, Mausoleums (Ord. 069-10HR) Si	R
)
Community Food Services F)
)
Day Care Centers, Adult (Ord. 008-09HR; 2-17-09)	R
	R
Government Offices I)
Hospitals I	>
Individual and Family Services, Not)
Otherwise Listed	
Museums and Galleries F	-
Post Offices F	
Postal Service Processing & Distribution I	
Schools, Administrative Facilities Figure 1. Schools and 1. Schools are selected as the school of t	

Schools, Business, Computer and	P
Management Training	
Schools, Fine Arts Instruction	P
Schools, Junior Colleges	P
Schools, Technical and Trade (Except	P
Truck Driving)	
Schools, Truck Driving	P
Zoos and Botanical Gardens	SR
Business, Professional and Personal	
<u>Services</u>	
Accounting, Tax Preparation,	P
Bookeeping, and Payroll Services	
Automatic Teller Machines	P
Automobile Parking (Commercial)	P
Automobile Rental or Leasing	P
Automobile Towing, Not Including	P
Storage Storage	1
Banks, Finance, and Insurance Offices	P
Body Piercing Facilities	SR
Building Maintenance Services, Not	P
Otherwise Listed	•
Car and Light Truck Washes (See also	P
Truck Washes)	
Carpet and Upholstery Cleaning Services	P
Computer Systems Design and Related	P
Services	
Clothing Alterations/Repairs; Footwear	P
Repairs	
Construction, Building, General	P
Contracting, without Outside Storage	
Construction, Special Trades, without	P
Outside Storage	
Employment Services	P
Engineering, Architectural, and Related	P
Services	
Exterminating and Pest Control Services	P
Funeral Homes and Services	P
Furniture Repair Shops and Upholstery	P
Hotels and Motels	P
Janitorial Services	P
Kennels	SR
Landscape and Horticultural Services	P
Laundromats, Coin Operated	P
Laundry and Dry Cleaning Services, Non-	P
Coin Operated	
Legal Services (Law Offices, Etc.)	P
Linen and Uniform Supply	P

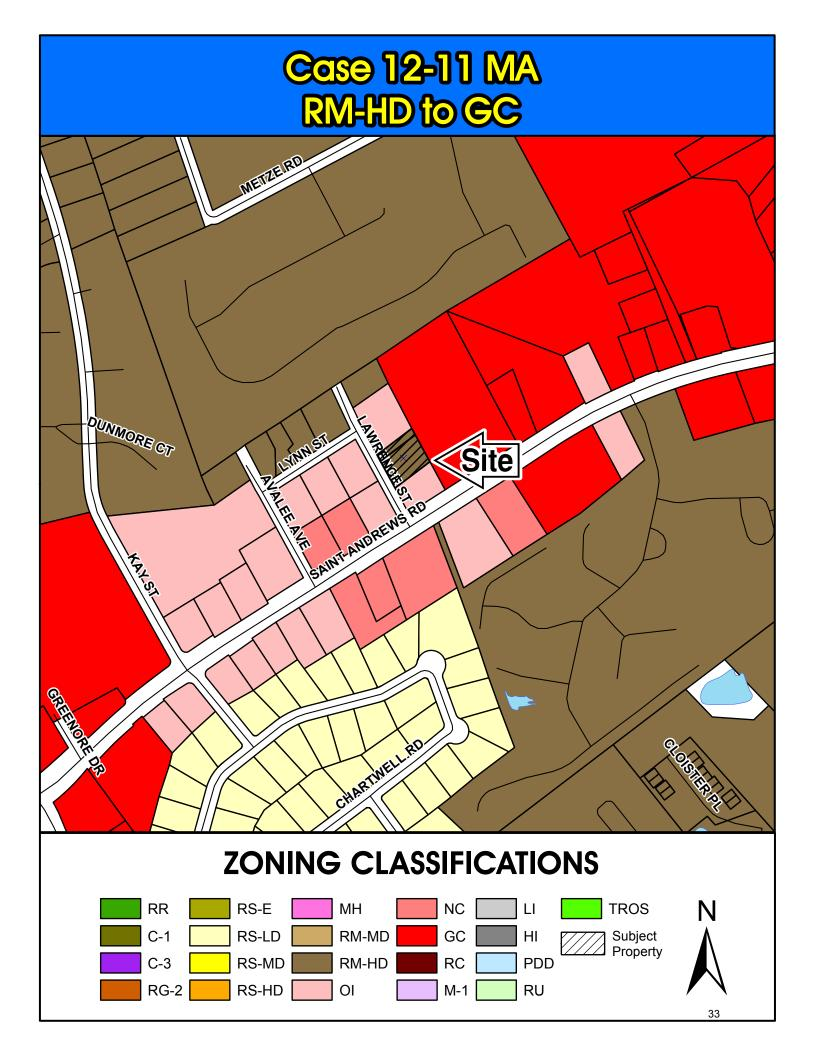
Locksmith Shops Management, Scientific, and Technical	P
	_
Consulting Services	P
Massage Therapists	P
Medical/Health Care Offices	P
Medical, Dental, or Related Laboratories	P
Motion Picture Production/Sound Recording	P
Office Administrative and Support Services, Not Otherwise Listed	P
Packaging and Labeling Services	P
Pet Care Services (Excluding Veterinary Offices and Kennels)	P
Photocopying and Duplicating Services	P
Photofinishing Laboratories	P
Photography Studios	P
Picture Framing Shops	P
Professional, Scientific, and Technical	P
Services, Not Otherwise Listed	
Publishing Industries	P
Real Estate and Leasing Offices	P
Rental Centers, with Outside Storage	SR
Rental Centers, without Outside Storage	P
Repair and Maintenance Services, Appliance and Electronics	SR
Repair and Maintenance Services, Automobile, Minor	P
Repair and Maintenance Services, Home and Garden Equipment	P
Repair and Maintenance Services, Personal and Household Goods	P
Research and Development Services	P
Security and Related Services	P
Tanning Salons	P
Tattoo Facilities (Ord 010-07HR; 2-20-07) and (Ord No. 054-08HR; 9-16-08)	P
Taxidermists	P
Theaters, Live Performances	P
Theaters, Motion Picture, Other Than Drive-Ins	P
Theaters, Motion Picture, Drive-Ins	SE
Travel Agencies (without Tour Buses or Other Vehicles)	P
Traveler Accommodations, Not Otherwise Listed	P
Truck (Medium and Heavy) Washes	P

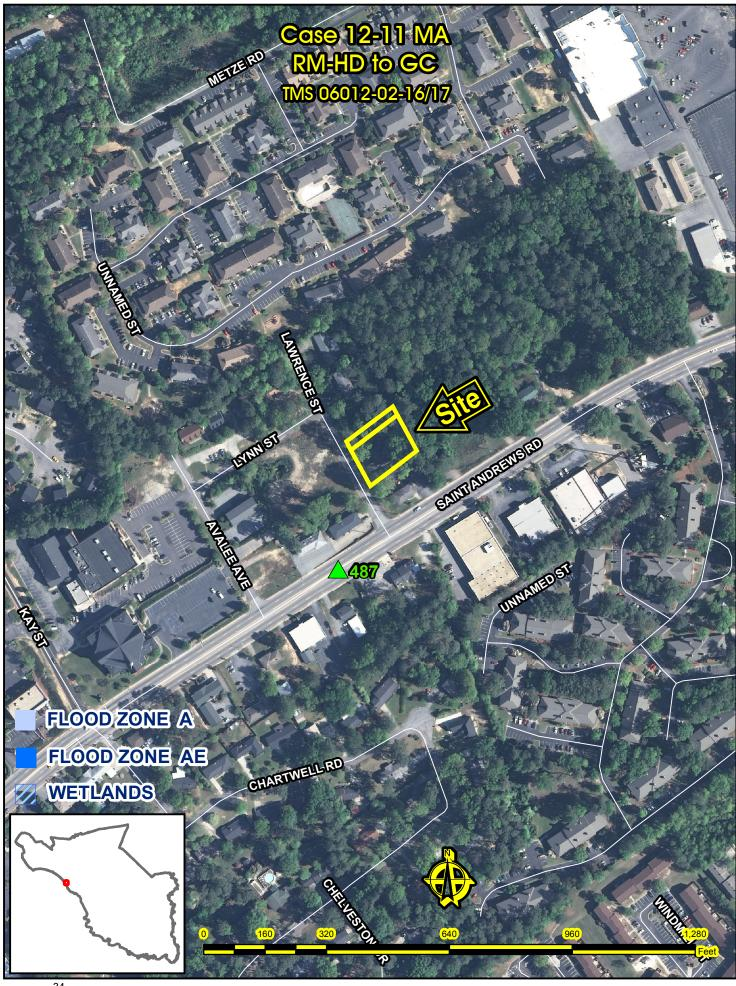
Veterinary Services (Non-Livestock,	P
May Include Totally Enclosed Kennels	
Operated in Connection with Veterinary	
Services)	D
Watch and Jewelry Repair Shops	P
Weight Reducing Centers	P
Retail Trade and Food Services	- D
Antique Stores (See Also Used	P
Merchandise Shops and Pawn Shops)	D
Appliance Stores	P
Art Dealers	P
Arts and Crafts Supply Stores	P
Auction Houses	P
Automotive Parts and Accessories Stores	P
Bakeries, Retail	P
Bars and Other Drinking Places	SR
Bicycle Sales and Repair	P
Boat and RV Dealers, New and Used	P
Book, Periodical, and Music Stores	P
Building Supply Sales with Outside	P
Storage	
Building Supply Sales without Outside	P
Storage	
Camera and Photographic Sales and	P
Service	
Candle Shops	P
Candy Stores (Confectionery, Nuts, Etc.)	P
Caterers, No On Site Consumption	P
Clothing, Shoe, and Accessories Stores	P
Coin, Stamp, or Similar Collectibles Shops	P
Computer and Software Stores	P
Convenience Stores (with Gasoline	Р
Pumps)	-
Convenience Stores (without Gasoline	P
Pumps)	1
Cosmetics, Beauty Supplies, and	P
Perfume Stores	•
Department, Variety or General	P
Merchandise Stores	•
Direct Selling Establishments, Not	P
Otherwise Listed	•
Drugstores, Pharmacies, with Drive-Thru	P
Drugstores, Pharmacies, without Drive-	P
Thru	
Electronic Shopping and Mail Order	P
Houses	
Fabric and Piece Goods Stores	P

Flea Markets, Indoor	P
Flea Markets, Outdoor	P
Floor Covering Stores	P
Florists	P
Food Service Contractors	P
Food Stores, Specialty, Not Otherwise Listed	P
Formal Wear and Costume Rental	P
Fruit and Vegetable Markets	P
Furniture and Home Furnishings	P
Garden Centers, Farm Supplies, or Retail Nurseries	P
Gift, Novelty, Souvenir, or Card Shops	P
Grocery/Food Stores (Not Including Convenience Stores)	P
Hardware Stores	P
Health and Personal Care Stores, Not Otherwise Listed	Р
Hobby, Toy, and Game Stores	P
Home Centers	P
Home Furnishing Stores, Not Otherwise Listed	P
Jewelry, Luggage, and Leather Goods (May Include Repair)	P
Liquor Stores	P
Manufactured Home Sales	SR
Meat Markets	P
Miscellaneous Retail Sales – Where Not Listed Elsewhere, and Where All Sales and Services are Conducted within an Enclosed Building	Р
Motor Vehicle Sales – Car and Truck – New and Used	P
Motorcycle Dealers, New and Used	P
Musical Instrument and Supplies Stores (May Include Instrument Repair)	P
News Dealers and Newsstands	P
Office Supplies and Stationery Stores	P
Optical Goods Stores	P
Outdoor Power Equipment Stores	P
Paint, Wallpaper, and Window Treatment Sales	Р
Pawnshops	P
Pet and Pet Supplies Stores	P
Record, Video Tape, and Disc Stores	P

Restaurants, Cafeterias	P
Restaurants, Full Service (Dine-In Only)	P
Restaurants, Limited Service (Delivery, Carry Out)	P
Restaurants, Limited Service (Drive- Thru)	P
Restaurants, Snack and Nonalcoholic Beverage Stores	P
Service Stations, Gasoline	P
Sporting Goods Stores	P
Television, Radio or Electronic Sales	P
Tire Sales	P
Tobacco Stores	P
Truck Stops	P
Used Merchandise Stores	P
Video Tape and Disc Rental	P
Warehouse Clubs and Superstores	P
Wholesale Trade	
Apparel, Piece Goods, and Notions	P
Beer/Wine/Distilled Alcoholic Beverages	SR
Books, Periodicals, and Newspapers	P
Drugs and Druggists' Sundries	SR
Durable Goods, Not Otherwise Listed	SR
Electrical Goods	SR
Flowers, Nursery Stock, and Florist Supplies	P
Furniture and Home Furnishings	SR
Groceries and Related Products	P
Hardware	P
Jewelry, Watches, Precious Stones	P
Lumber and Other Construction Materials	SR
Machinery, Equipment and Supplies	SR
Market Showrooms (Furniture, Apparel, Etc.)	SR
Motor Vehicles, New Parts and Supplies	SR
Motor Vehicles, Tires and Tubes	SR
Nondurable Goods, Not Otherwise Listed	SR
Paints and Varnishes	SR
Paper and Paper Products	P
Plumbing & Heating Equipment and Supplies	SR
Professional and Commercial Equipment and Supplies	P

Sporting and Recreational Goods and	P
Supplies (Except Sporting Firearms and	
Ammunition)	
Sporting Firearms and Ammunition	SR
Tobacco and Tobacco Products	SR
Toys and Hobby Goods and Supplies	P
Transportation, Information,	
Warehousing, Waste Management, and	
Utilities	
Bus Facilities, Interurban	P
Bus Facilities, Urban	P
Charter Bus Industry	P
Courier Services, Substations	P
Limousine Services	P
Radio and Television Broadcasting	P
Facilities (Except Towers)	
Radio, Television, and Other Similar	SE
Transmitting Towers	
Scenic and Sightseeing Transportation	P
Taxi Service Terminals	P
Utility Company Offices	P
Utility Service Facilities (No Outside	P
Storage)	
Warehouses (General Storage, Enclosed,	SR
Not Including Storage of Any	
Hazardous Materials or Waste as	
Determined by Any Agency of the	
Federal, State or Local Government)	
Warehouses, Self-Storage	SR
Warehouses, Self-Storage	SR
Manufacturing, Mining, and Industrial	
<u>Uses</u>	
Bakeries, Manufacturing	P
Medical Equipment and Supplies	P
Printing and Publishing	P
Signs	P
Sexually Oriented Businesses	SR





CASE 12-11 MA From RM-HD to GC

TMS# 06012-02-16, 17

Lawrence Street





35



Map Amendment Staff Report

PC MEETING DATE: March 5, 2012 RC PROJECT: 12-12 MA

APPLICANT: Josh Williamson PROPERTY OWNER: Gilbert E Blizzard Jr.

LOCATION: 11325 Garners Ferry

TAX MAP NUMBER: 35200-09-06 and 60

ACREAGE: 2.35 acres

EXISTING ZONING: PDD PROPOSED ZONING: RC

PC SIGN POSTING: February 17, 2012

Staff Recommendation

Disapproval

Background /Zoning History

The original zoning, Rural District (RU) was adopted September 7, 1977. The current zoning, Planned Development District (PDD) reflects the zoning as approved in 2004 under 04-02MA (Ordinance 076-03HR).

The subject properties were part of a rezoning request for a change from Planned Development District (PDD) to Rural Commercial District (RC) in 2010. The application was denied by County Council in September of 2010.

The parcel contains five hundred and seventy six (576) feet of frontage along Garners Ferry Road (U.S. HWY 378).

Summary

The Rural Commercial District (RC) recognizes the need to provide for areas within Richland County where residents of the more isolated agricultural and rural residential districts and residents located beyond the limits of service of the municipalities can receive convenience merchandising and services. It is intended to be a flexible district allowing a mixture of uses in order to accommodate commercial and service activities oriented primarily to serving the needs of persons who live in nearby areas. The RC District is proposed to be within or adjacent to residential neighborhoods where large commercial uses are inappropriate, but where the small neighborhood oriented business are useful and desired. This district is further designed to be located at or near intersections of arterial and/or major collector roads so as to prevent the spreading of commercial uses down the major corridors or into the surrounding countryside.

Minimum lot area/maximum density: Minimum lot area requirement: 22,000 square feet or as required by DHEC. Maximum density: there is no maximum density standard.

- The gross density for this site is approximately: 5 dwelling units
- The net density for this site is approximately: 3 dwelling units

Direction	Existing Zoning	Use
North:	RU	Residence
South:	RU	Tri County Electric substation
East:	RU	Tri County Electric substation
West:	RU	Residence

The <u>2009 Richland County Comprehensive Plan "Future Land Use Map"</u> designates this area as **Rural** in the **Southeast Planning Area**.

Rural Area

<u>Objective</u>: "Commercial/Office activities should be I ocated at major traffic junctions where existing commercial and office uses are located and not encroach or penetrate established residential areas. Small scale agricultural related commercial uses, located on-site with residences, are appropriate provided adequate buffering/setbacks are available and the commercial use is in character with the area."

<u>Non-Compliance</u>: The property is surrounded by rural residential lots, in addition to the lack of operating commercial or office uses in the immediate area. The parcel does however contain access to a principle arterial and is adjacent to Tri County Electric.

Traffic Impact

The 2010 SCDOT traffic count (Station # 173), west of the subject parcel on G arners Ferry Road (US HWY 378) shows 16,300 Average Daily Trips (ADT's). Garners Ferry Road (US HWY 378) is classified as a four lane divided Principle Arterial, maintained by SCDOT with a design capacity of 33,600 ADT's. Garners Ferry Road (US HWY 378) is currently operating at a Level of Service (LOS) "A".

There are no planned or programmed improvements for this section of Garners Ferry Road.

Conclusion

The parcel is located along a major highway, but not located at a major intersection; there is an existing one story structure of approximately 1,740 square feet on the parcel currently being utilized as the J & R Pub and Grill. Another structure on the property is being utilized as a fireworks stand. The closest major intersection is Garners Ferry Road and McCords Ferry Road located 2 miles east of the site. The closest established general commercial use is the Center Express convenience store and gas station located .4 miles west of the subject parcel on the south side of Garners Ferry Road and is considered non-conforming. East of the site within approximately eight hundred and sixty six (866) feet is a Rural Commercial District (RC) that was rezoned in 2009 under case 09-11MA (Ordinance 075-09HR) with an existing one thousand two hundred and twenty three (1,223) square foot building.

The RC District allows uses such as automobile parking (commercial), hotel and motels, repair and maintenance services automobile minor, convenience stores with pumps, and liquor stores. The RC zoning district limits the floor area of the structure to 20,000 square feet.

"The maximum structure coverage in the RC District shall be fifty percent (50%). New structures in the RC District shall have an aggregate building footprint of not more than twenty thousand (20,000) square feet. The aggregate gross floor area of new structures shall not exceed twenty thousand (20,000) square feet. Existing structures shall not be expanded to exceed an aggregate building footprint or aggregate gross floor area of twenty thousand (20,000) square feet." [sec. 26-97 (c) (3)]. "

The structure size limitation could limit the development and economic viability of any retail land use on the subject site. The size limitation was deliberately included in the Land Development Code to limit the commercialization of rural areas of the County, while still allowing for limited commercial services and small neighborhood oriented business that are useful and desired near intersections of arterial and/or major collector roads.

The conditions of the Planned Development District (PDD) under Ordinance No. 076-03HR state the following;

"The subject site is limited to the <u>locations depicted in the site plan</u>; attachment B identifies a site plan layout which is part of the ordinance. (Section II A) The use of the subject site shall be limited to the uses, and their locations, described in attachment B (Section II B). All development shall conform to the land development regulations in effect when an individual development permit application is received (Section II C). The Planning Commission is hereby authorized to make minor amendments, as determined by the Zoning Administrator, to attachment B pursuant to the provisions of section 26-70.17 of the County Code of Ordinances (or its relevant successor regulations)."

The conditions under Ordinance Number 076-03HR were approved as part of the Planned Development District (PDD) identifying building locations with a truck wash/garage, a mobile home, and a one story restaurant. To date the truck wash/garage building has burned down, the mobile home has been removed from the site, and the previously referred restaurant is currently in operation. The property owner and any subsequent owners can rebuild and operate the truck wash/garage as a permitted use under the approved Planned Development District (PDD). The established Planned Development District (PDD) can not be amended unless it were to establish mixed uses as required under the new Planned Development District (PDD) guidelines. Chapter 29 of the South Carolina Local Government Comprehensive Planning and Enabling Act of 1994 requires all Planned Development Districts (PDD) to include commercial, residential, office or a combination thereof. Article 5 section 6-29-730 Zoning districts; matters regulated; uniformity; zoning techniques subsection C(4) defines a planned development as;

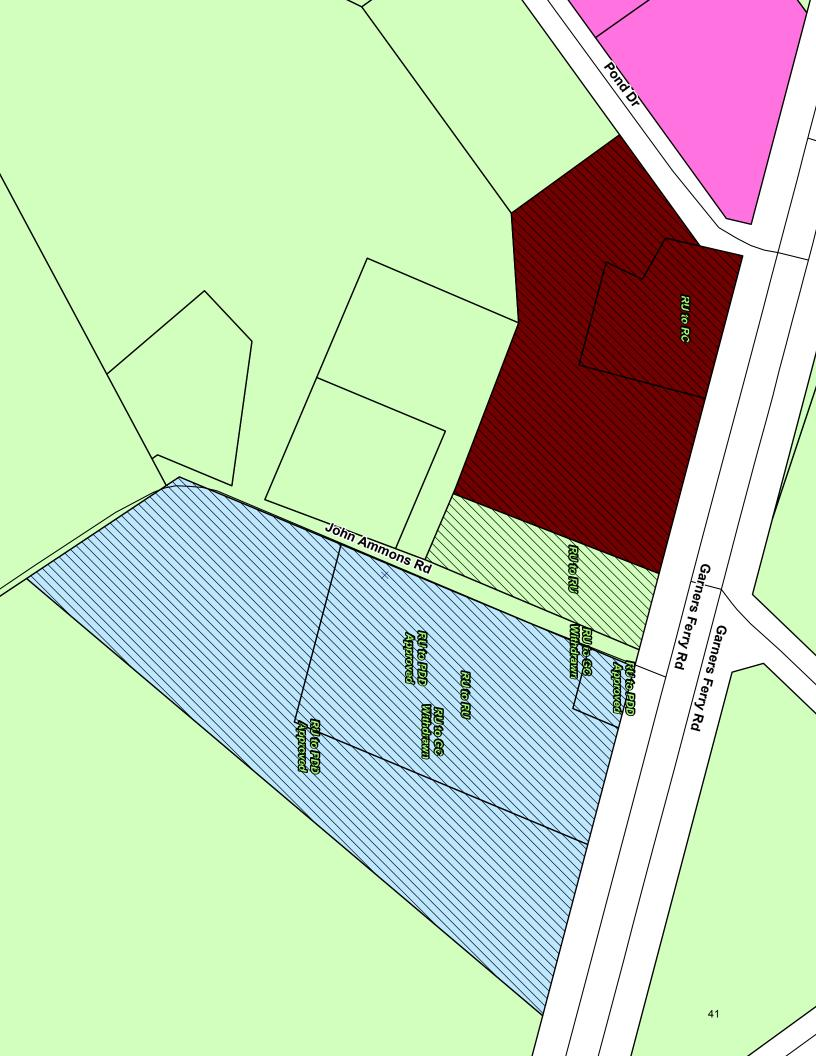
""Planned development district" or a dev elopment project comprised of housing of different types and densities and of compatible commercial uses, or shopping centers, office parks, and mixed-use developments."

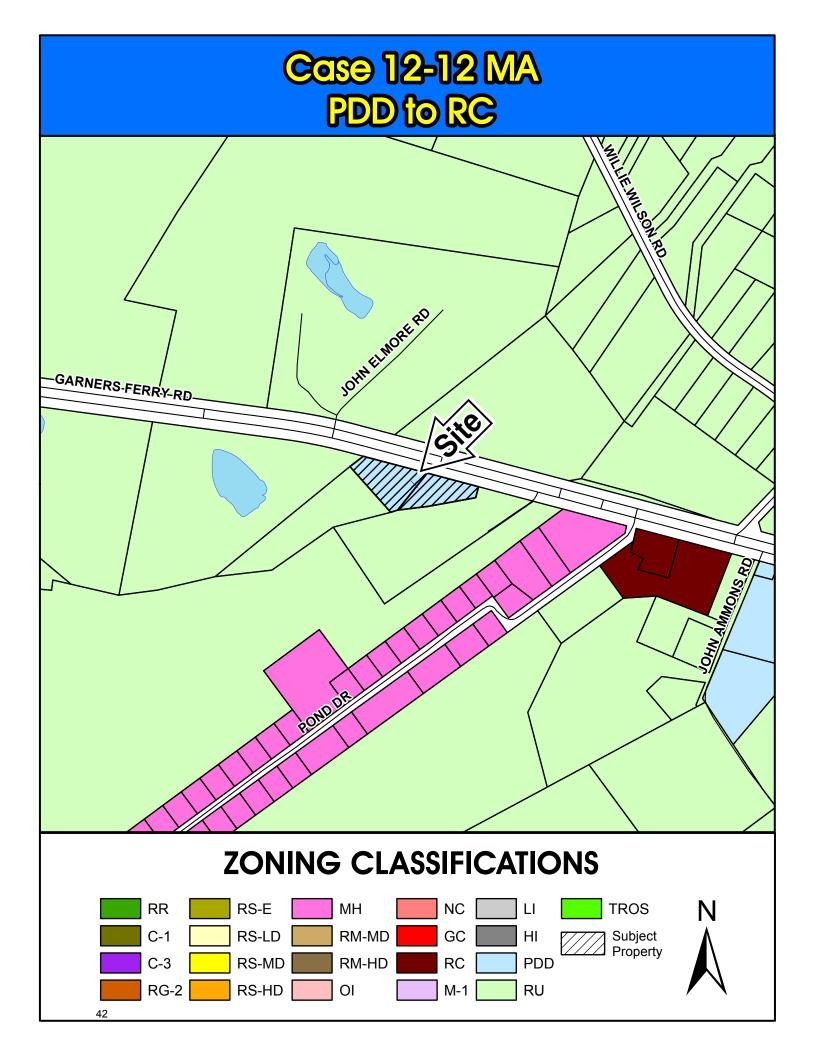
Three parcels east of the subject site are zoned (Planned Development District) PDD for commercial uses. The first Planned Development District (PDD) zoned parcel east of the subject site contains a vacant restaurant; the southern parcel contains a vacant residential structure and both parcels are part of a Planned Development District (PDD) approved in 2004 under 04-26MA (Ordinance 011-04HR). Contiguous to the east of the vacant restaurant and residential parcel is a Planned Development District (PDD) zoned parcel that was approved in 1998 under 98-011MA (Ordinance 007-98HR). The parcel contains a vacant eight thousand (8,000) square foot steel building. The intent of the Planned Development District (PDD) was to allow the operation of a flea market onsite.

The Congaree Run fire station (station number 29) is located on Old Congaree Run roughly 3.5 miles west of the subject parcel. Fire hydrants are not available in proximity to the subject parcel. The proposed rezoning would not have a negative impact on public services or traffic. Water and sewer is provided by well and septic.

Based upon the rural residential character and zoning districts nearby and in coordination with the recommendation of the Comprehensive Plan for commercial uses to be located at major traffic junctions, staff is of the opinion that the proposed zoning map amendment is not in keeping with the local character and as such cannot support the request. Therefore, the planning staff recommends **Disapproval** of this map amendment.

Zoning Public Hearing Date









Map Amendment Staff Report

PC MEETING DATE: March 5, 2012 RC PROJECT: 12-13 MA

APPLICANT: Michael J. Reynolds

PROPERTY OWNER: Michael and Carrie Reynolds

LOCATION: 1236 Richard Franklin Road

TAX MAP NUMBER: 01415-02-15 and 25

ACREAGE: 1.99 acres

EXISTING ZONING: RU PROPOSED ZONING: RS-E

PC SIGN POSTING: February 17, 2012

Staff Recommendation

Disapproval

Background /Zoning History

The current zoning, Rural District (RU) reflects the original zoning as adopted September 7, 1977.

A variance was requested for the subject property under 12-01V. The Board of Zoning Appeals denied the request; however the minutes have not been approved and the decision is not final.

The parcels contain one hundred and sixty one (161) feet of frontage along Richard Franklin Road.

Summary

The Residential Single-family Estate District (RS-E) is intended to be used for single family, detached dwelling units on large "estate" lots. The requirements for this district are designed to provide for a low to medium density rural setting for residential development in areas that separate more urban communities from the truly rural portions of Richland County.

Minimum lot area is 20,000 square feet, or as determined by DHEC, but in no case shall it be less than 20,000 square feet. The maximum density standard: no more than one principal dwelling unit may be placed on a lot except for permitted accessory dwellings.

- The gross density for this site is approximately: 4 dwelling units
- The net density for this site is approximately: 3 dwelling units

Direction	Existing Zoning	Use
North:	RU	Residence
South:	RU	Residence
East:	RS-LD	Undeveloped
West:	NA	Lake Murray

The <u>2009 Richland County Comprehensive Plan "Future Land Use Map"</u> designates this area as **Suburban** in the **North West Planning Area**.

Suburban Area

<u>Objective</u>: "Residential areas are encouraged to contain a mix of residential and civic land uses. Existing single family developments may be adjacent to multifamily or a PDD including a buffer from higher intensity uses. Residential developments should occur at medium densities of 4-8 dwelling units per acre."

Non-Compliance: The rezoning does not comply with the Comprehensive Plan's recommended density. The Residential Single-family Estate District (RS-E) permits minimum 20,000 square foot lots or 2.2 dwelling units per acre.

Traffic Impact

The 2010 SCDOT traffic count (Station # 637) located northwest of the subject parcel on Johnson Marina Road identifies 4,200 Average Daily Trips (ADT's). Johnson Marina Road is classified as a two lane undivided Collector, maintained by SCDOT with a design capacity of 8,600 ADT's. Johnson Marina Road is currently operating at Level of Service (LOS) "A".

There are no planned or programmed improvements for Johnson Marina Road.

Conclusion

The subject parcels are somewhat wooded with an existing metal-paneled storage garage on site, a fifth-wheel trailer, and a gentle to moderate slope toward the lake. The subject parcel is bound by Lake Murray to the west. North and south the parcels are zoned Rural (RU) and contain residences. East of the subject property is an undeveloped Residential Single-Family Low Density (RS-LD) zoned parcel. The existing Rural District (RU) permits minimum 33,000 square foot lots at 1.3 dwelling units per acre; whereas the Residential Single-Family Estate District (RS-E) permits a minimum 20,000 square foot lots at 2.2 dwelling units per acre. The recommended density identified in the Suburban Area in the North West Planning Area is 4-8 dwelling units per acre.

The subject parcels are .79 miles southeast of Lake Murray Elementary School and are part of Lexington/Richland School District Five. Water is provided by the City of Columbia and sewer is provided by Richland County. The Dutch Fork/Ballentine fire station (number# 20) is located on Broad River Road 2.77 miles northeast of the subject parcel. There are no fire hydrants located in the immediate area. The proposed map amendment would not negatively impact public services or traffic.

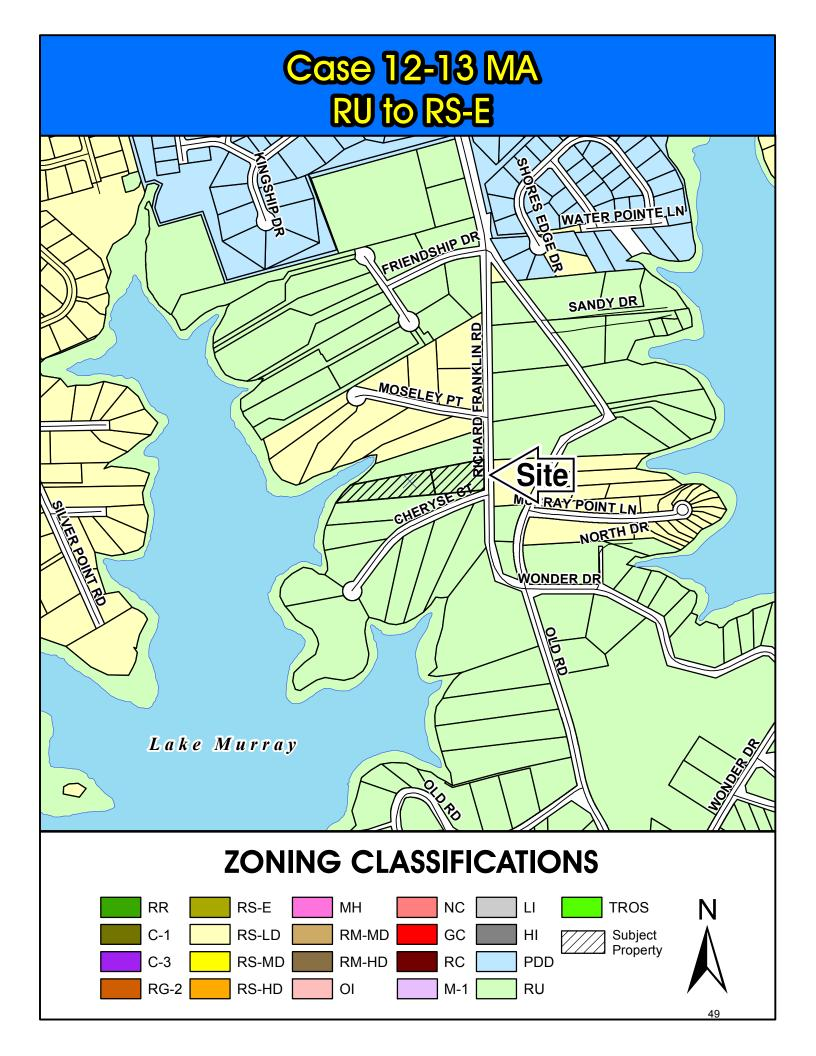
Although the RS-E District would come closer to meeting the recommended intent of the Comprehensive Plan for 4-8 dwelling units per acre, staff is of the opinion that the proposed district would begin to establish a development pattern in this vicinity which would be out of character with the existing rural zoning and the established land development pattern of the existing subdivision. For this reason, the staff believes that the proposed rezoning would be inconsistent with zoning on nearby properties and cannot support the request.

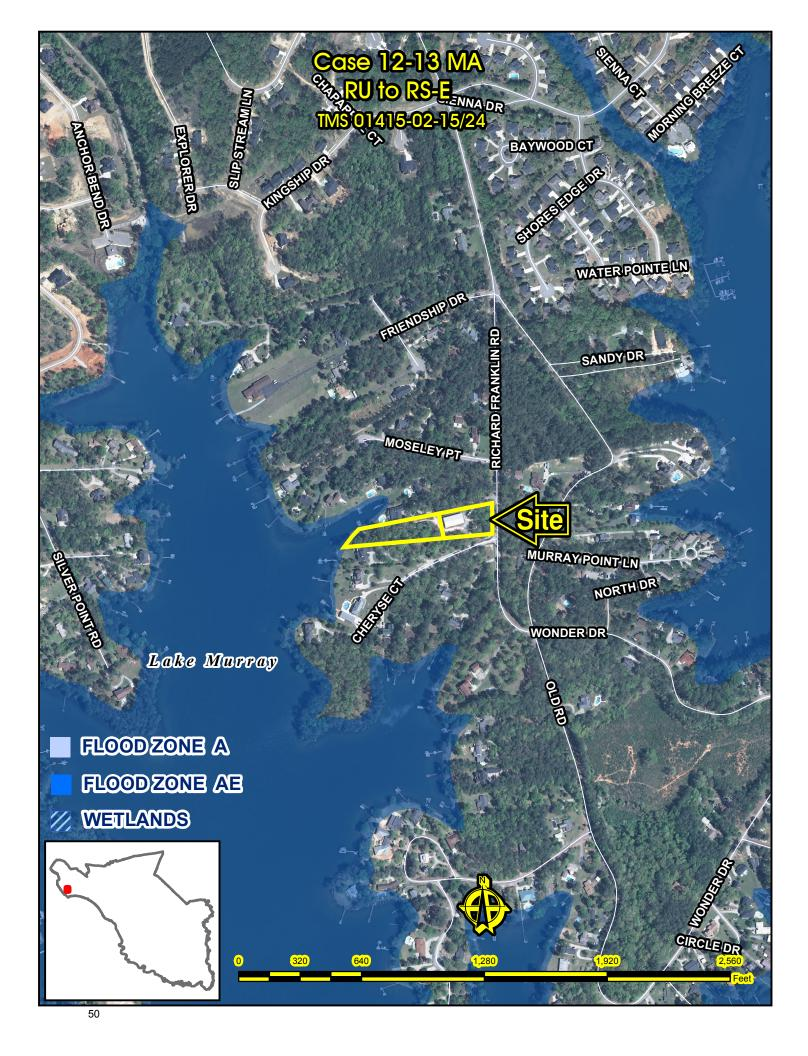
Based upon this rationale and the fact that the proposed zoning map amendment **is not in compliance** with the Comprehensive Plan the planning staff recommends **Disapproval** of this map amendment.

Zoning Public Hearing Date

The zoning change from RU (Rural) to RS-E (Residential Estate) would permit the introduction of the following uses which were not allowed previously in the original zoning

	RS-
USE TYPES	MD
Single-Family, Zero Lot Line, Common	SE
Single-Family, Zero Lot Line, Parallel	SR







Map Amendment Staff Report

PC MEETING DATE: March 5, 2012
RC PROJECT: 12-14 MA
APPLICANT: Lee Blythe

PROPERTY OWNER: Marion Bouknight

LOCATION: Old Tamah Road

TAX MAP NUMBER: 03500-04-08 (p) and 24 (p)

ACREAGE: 29.61 acres

EXISTING ZONING: RU PROPOSED ZONING: RS-MD

PC SIGN POSTING: February 17, 2012

Staff Recommendation

Approval

Background /Zoning History

The current zoning, Rural District (RU), reflects the original zoning as adopted September 7, 1977.

The parcel contains five hundred and thirty six (536) feet of frontage along Old Tamah Road.

Summary

The Residential Single Family Medium Density District (RS-MD) is intended as a single family, detached residential district of medium densities, and the requirements for this district are designed to maintain a suitable environment for single family living.

Minimum lot area is 8,500 square feet, or as determined by DHEC. The maximum density standard: no more than one principal dwelling unit may be placed on a lot except for permitted accessory dwellings.

- The gross density for this site is approximately: 151 dwelling units
- The <u>net density</u> for this site is approximately: 105 dwelling units

Direction	Existing Zoning	Use
North:	RU	Undeveloped
South:	RU	Residence
East:	RS-MD	Residential Subdivision (Kingston Village)
West:	RU	Residence

The <u>2009 Richland County Comprehensive Plan "Future Land Use Map"</u> designates this area as **Suburban** in the **North West Planning Area**.

Suburban Area

<u>Objective</u>: "Residential areas are encouraged to contain a mix of residential and civic land uses. Existing single family developments may be adjacent to multifamily or a PDD including a buffer from higher intensity uses. Residential developments should occur at medium densities of 4-8 dwelling units per acre."

<u>Compliance</u>: The proposed zoning would allow a development density similar to the surrounding area and would otherwise meet the recommended density identified in the Comprehensive Plan.

Traffic Impact

The 2010 SCDOT traffic count (Station # 573) located east of the subject parcel on Old Tamah Road identifies 2,800 Average Daily Trips (ADT's). Old Tamah Road is classified as a two lane undivided Collector, maintained by SCDOT with a design capacity of 8,600 ADT's. Old Tamah Road is currently operating at Level of Service (LOS) "A".

There are no planned or programmed improvements for this section of Old Tamah Road.

Conclusion

The subject parcel is mostly wooded and un developed. The property has mild slopes, no sidewalks and contains a rudimentary concrete drive leading to the interior. The surrounding area is characterized by scattered larger lot residential parcels, agricultural uses, mediumdensity developed subdivisions, such as Ridgecreek and K ingston Village, as well as institutional uses, such as Dutch Fork Middle and Dutch Fork High School. West, north, and south of the subject parcel are a number of Rural District (RU) zoned parcels that contain residential uses. There is also a Residential Single-family Medium Density District (RS-MD) zoned subdivision (Kingston Village, case number 06-58MA Ordinance No. 117-06HR) with less than fifty lots, east of the subject parcel on Old Tamah Road.

The subject parcel is within the boundaries of Lexington/Richland School District Five. Dutch Fork Middle School is .4 miles to the east of the subject parcel on Old Tamah Road. Water service would be provided by the City of Columbia and sewer service would be provided by Richland County. There is a fire hydrant located on site along Old Tamah Road. The Dutch Fork/Ballentine fire station (station number 20) is located on Broad River Road, approximately 1.6 miles south of the subject parcel.

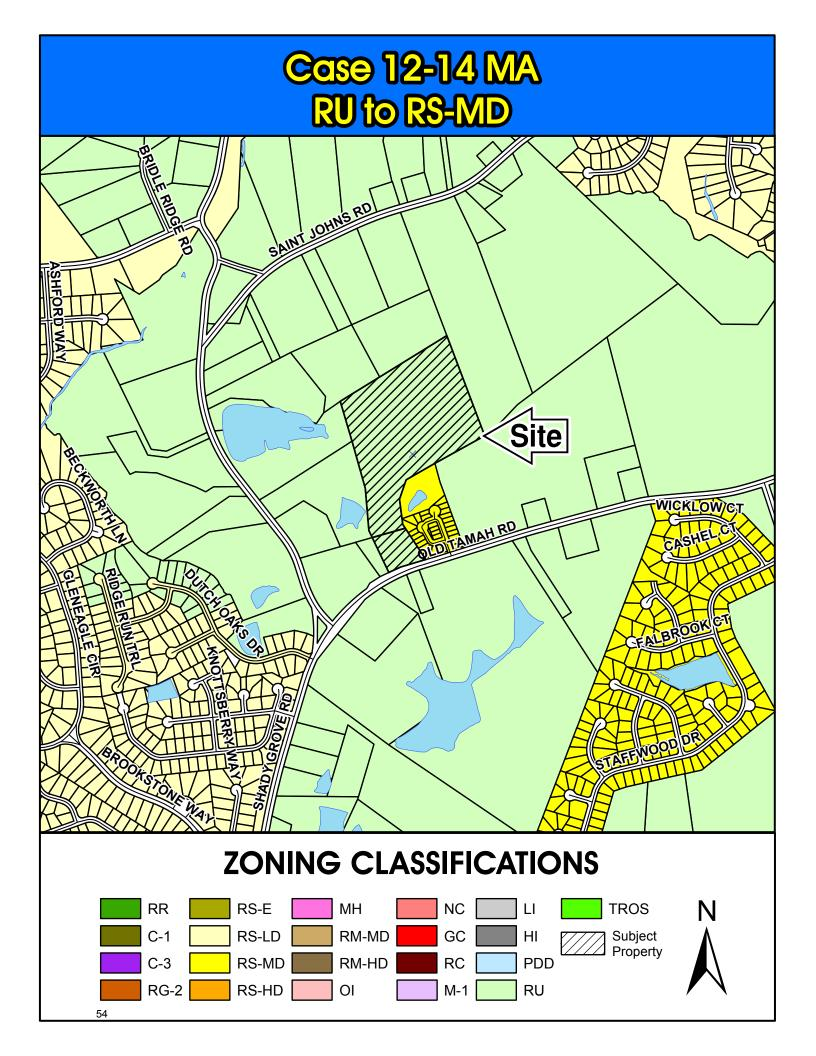
Based upon the residential zoning and land use in the vicinity, as well as the compatibility to the Comprehensive Plan recommendation for residential uses, staff can support the rezoning request.

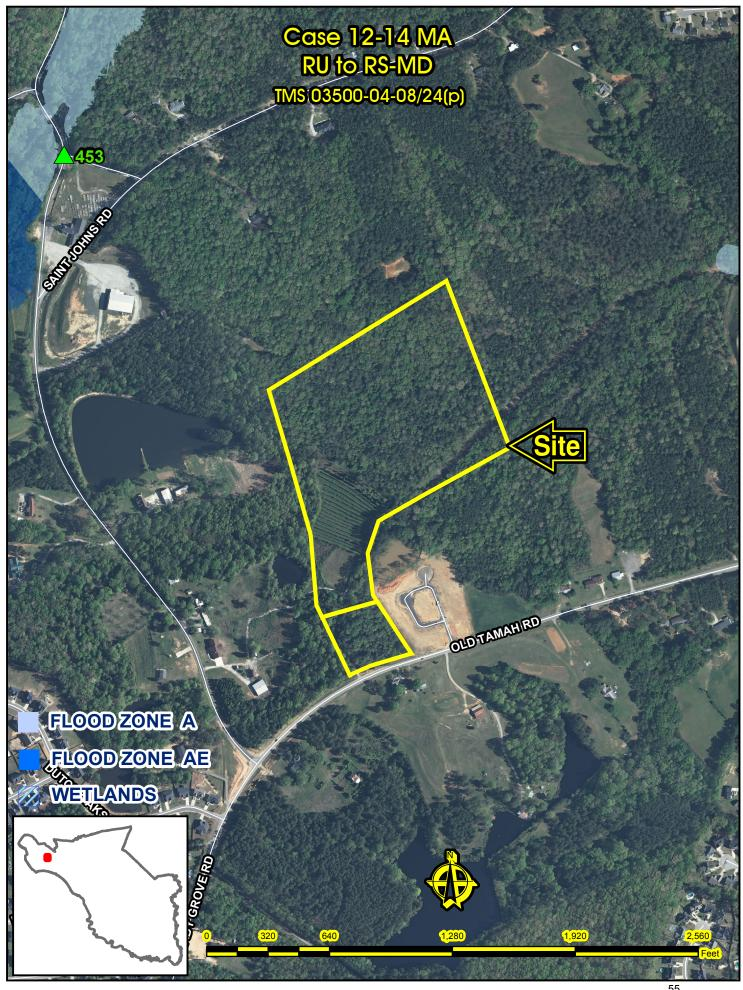
As the proposed zoning map amendment is in compliance with the Comprehensive Plan the planning staff recommends **Approval** of this map amendment.

Zoning Public Hearing Date

The zoning change from RU (Rural) to RS-MD (Residential Medium Density) would permit the introduction of the following uses which were not allowed previously in the original zoning

USE TYPES	RS- MD
Single-Family, Zero Lot Line, Common	SE
Single-Family, Zero Lot Line, Parallel	SR







Map Amendment Staff Report

PC MEETING DATE: March 5, 2012
RC PROJECT: 12-15 MA
APPLICANT: Tanya Boyd
PROPERTY OWNER: Tanya Boyd

LOCATION: 2400 Alpine Road

TAX MAP NUMBER: 19901-02-28
ACREAGE: .34 acres
EXISTING ZONING: RS-LD
PROPOSED ZONING: GC

PC SIGN POSTING: February 17, 2012

Staff Recommendation

Disapproval

Background /Zoning History

The current zoning, Residential Single-family Low Density District (RS-LD), reflects the original zoning as adopted September 7, 1977.

The parcel contains one hundred and sixteen (116) feet of frontage along Alpine Road.

Summary

The General Commercial (GC) District is intended to accommodate a variety of commercial and nonresidential uses characterized primarily by retail, office, and service establishments oriented primarily to major traffic arteries or extensive areas of predominantly commercial usage.

No minimum lot area, except as required by DHEC. The maximum allowed density for residential uses is sixteen (16) dwelling units per acre.

- The gross density for this site is approximately: 5 dwelling units
- The <u>net density</u> for this site is approximately: 3 dwelling units

Direction	Existing Zoning	Use
North:	GC	Railroad and Undeveloped
South:	M-1	Hydraulic parts and service center
East:	RS-LD	Residence
West:	M-1	Storage facility

The <u>2009 Richland County Comprehensive Plan "Future Land Use Map"</u> designates this area as **Suburban** in the **North East Planning Area**.

Suburban Area

<u>Objective</u>: Commercial/Office activities should be located at traffic junctions or areas where existing commercial and office uses are located. These uses should not encroach on established residential areas.

<u>Non-Compliance</u>: The parcel is not located at a traffic junction. The proposed commercial zoning would encroach upon an established residential area.

Traffic Impact

The 2010 SCDOT traffic count (Station # 499) located east of the subject parcel on Alpine Road identifies 8,600 Average Daily Trips (ADT's). Alpine Road is classified as a two lane undivided Collector, maintained by SCDOT with a design capacity of 8,600 ADT's. Alpine Road is currently operating at Level of Service (LOS) "C".

There are no planned or programmed improvements for this section of Alpine Road

Conclusion

The subject parcel contains an existing brick, single-family residence. The property is adjacent to an active railroad right-of-way. The immediate surrounding area is characterized by residential and an industrial use. South of the subject parcel is a Light Industrial District (M-1) parcel that contains a hydraulic parts retail and service center. North and east of the subject parcel properties have developed residentially. The General Commercial District (GC) permits certain uses outright, such as residential, recreational, institutional, educational, civic, business and professional services, wholesale trade, transportation, information, warehousing, utilities, and retail trade and food services. Otherwise, all properties to the south of the railway and east of Alpine Road are residential in nature.

The subject parcel is within the boundaries of School District Two. The E.L. Wright Middle School is located .49 miles east of the subject parcel on Alpine Road. Water service would be provided by the City of Columbia and sewer service would be provided by East Richland County Public Service District. There is a fire hydrant located south of the subject parcel on Alpine Road. The Jackson Creek fire station (station number 32) is located on Two Notch Road, approximately .94 miles northeast of the subject parcel.

From the viewpoint of staff, the railway serves as an appr opriate boundary to separate the commercial zoning and uses to the northwest from the established residential uses along Alpine Road. Rezoning of this parcel would establish a precedent for the rezoning of additional parcels along Alpine Road and serve to the detriment of the neighborhoods nearby. Furthermore, allowing commercial zoning eastward along Alpine Road would encroach upon the established residential areas identified in the "Objectives" of the Comprehensive Plan.

Based upon this rationale and the fact that the proposed zoning map amendment is **not** in **compliance** with the Comprehensive Plan, planning staff recommends **Disapproval** of this map amendment.

Zoning Public Hearing Date

The zoning change from RS-LD (Residential –Low Density) to GC (General Commercial) would permit the introduction of the following uses which were not allowed previously in the original zoning

	CC
USE TYPES	GC
Continued Care Retirement Communities	SR
Dormitories	SE
Multi-Family, Not Otherwise Listed	P
Single-Family, Zero Lot Line, Common	SR
Fraternity and Sorority Houses	P
Group Homes (10 or More)	SE
Rooming and Boarding Houses	P
Special Congregate Facilities	SE
	SR
Amusement or Water Parks, Fairgrounds Amusement Arcades	P P
	SR
Batting Cages Billiard Parlors	P P
	<u>г</u> Р
Bowling Centers Clube of Lodges (Ord No 054 081D) 0	
Clubs or Lodges (Ord No.054-08HR; 9-	P
Dance Studios and Schools	P
Go-Cart, Motorcycle and Similar Small	SR
Vehicle Tracks	SK
Golf Courses	SR
Golf Courses, Miniature	P
Golf Driving Ranges (Freestanding)	SR
Marinas and Boat Ramps	P
Martial Arts Instructional Schools	P
Physical Fitness Centers	P
Shooting Ranges, Indoor	P
Skating Rinks	<u>Р</u>
Institutional, Educational and Civic	1
Uses	
<u> </u>	
Ambulance Services, Transport	P
Animal Shelters	SR
Auditoriums, Coliseums, Stadiums	P
Cemeteries, Mausoleums (Ord. 069-10HR)	SR
Colleges and Universities	P

Community Food Services	P
Courts	P
Day Care Centers, Adult (Ord. 008-09HR; 2-17-09)	SR
Day Care, Child, Licensed Center (Ord. 008-09HR; 2-17-09)	SR
Government Offices	P
Hospitals	P
Individual and Family Services, Not Otherwise Listed	P
Museums and Galleries	P
Nursing and Convalescent Homes	P
Post Offices	P
Postal Service Processing & Distribution	P
Schools, Administrative Facilities	P
Schools, Business, Computer and Management Training	P
Schools, Fine Arts Instruction	P
Schools, Junior Colleges	P
Schools, Technical and Trade (Except Truck Driving)	P
Schools, Truck Driving	P
Zoos and Botanical Gardens	SR
Business, Professional and Personal Services	
Accounting, Tax Preparation, Bookeeping, and Payroll Services	P
Advertising, Public Relations, and Related Agencies	P
Automatic Teller Machines	P
Automobile Parking (Commercial)	P
Automobile Rental or Leasing	P
Automobile Towing, Not Including Storage	P
Banks, Finance, and Insurance Offices	P
Barber Shops, Beauty Salons, and Related Services	P
Bed and Breakfast Homes/Inns (Ord. 020-10HR; 5-4-10)	SR
Body Piercing Facilities	SR
Building Maintenance Services, Not Otherwise Listed	P
Car and Light Truck Washes (See also	P

Truck Washes)	
Carpet and Upholstery Cleaning Services	P
Computer Systems Design and Related	P
Services	
Clothing Alterations/Repairs; Footwear	P
Repairs	
Construction, Building, General	P
Contracting, without Outside Storage	
Construction, Special Trades, without	P
Outside Storage	
Employment Services	P
Engineering, Architectural, and Related	P
Services	
Exterminating and Pest Control Services	P
Funeral Homes and Services	P
Furniture Repair Shops and Upholstery	P
Hotels and Motels	P
Janitorial Services	P
Kennels	SR
Landscape and Horticultural Services	P
Laundromats, Coin Operated	P
Laundry and Dry Cleaning Services, Non-	P
Coin Operated	1
Legal Services (Law Offices, Etc.)	P
Linen and Uniform Supply	P
Locksmith Shops	P
Management, Scientific, and Technical	P
Consulting Services	
Massage Therapists	P
Medical/Health Care Offices	P
Medical, Dental, or Related Laboratories	P
	P
Motion Picture Production/Sound Recording	Ρ
Office Administrative and Support	P
Services, Not Otherwise Listed	1
Packaging and Labeling Services	P
	<u>Р</u>
Pet Care Services (Excluding Veterinary Offices and Kennels)	Г
Photocopying and Duplicating Services	P
Photofinishing Laboratories	P
Photography Studios	P
Picture Framing Shops	P
Professional, Scientific, and Technical	P
1 1010551011a1, Determine, and Technical	1

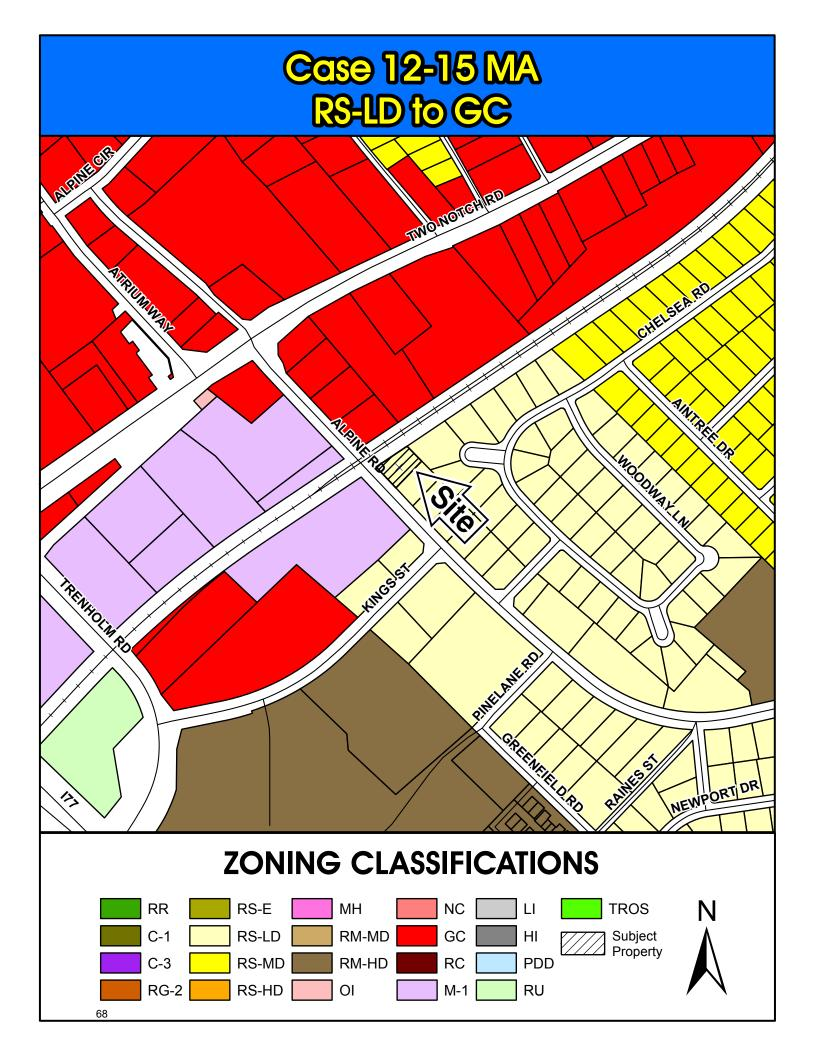
Services, Not Otherwise Listed	
Publishing Industries	P
Real Estate and Leasing Offices	P
Rental Centers, with Outside Storage	SR
Rental Centers, without Outside Storage	P
Repair and Maintenance Services,	SR
Appliance and Electronics	
Repair and Maintenance Services,	P
Automobile, Minor	
Repair and Maintenance Services, Home	P
and Garden Equipment	
Repair and Maintenance Services,	P
Personal and Household Goods	
Repair and Maintenance Services,	P
Television, Radio, or Other Consumer	
Electronics	
Research and Development Services	P
Security and Related Services	P
Tanning Salons	P
Tattoo Facilities (Ord 010-07HR; 2-20-	P
07) and (Ord No. 054-08HR; 9-16-08)	
Taxidermists	P
Theaters, Live Performances	P
Theaters, Motion Picture, Other Than	P
Drive-Ins	
Theaters, Motion Picture, Drive-Ins	SE
Travel Agencies (without Tour Buses	P
or Other Vehicles)	
Traveler Accommodations, Not	P
Otherwise Listed	
Truck (Medium and Heavy) Washes	P
Vending Machine Operators	
Veterinary Services (Non-Livestock,	P
May Include Totally Enclosed Kennels	
Operated in Connection with Veterinary	
Services)	D
Watch and Jewelry Repair Shops	P
Weight Reducing Centers	P
Retail Trade and Food Services	D
Antique Stores (See Also Used	P
Merchandise Shops and Pawn Shops)	D
Appliance Stores	P
Art Dealers	P
Arts and Crafts Supply Stores	P

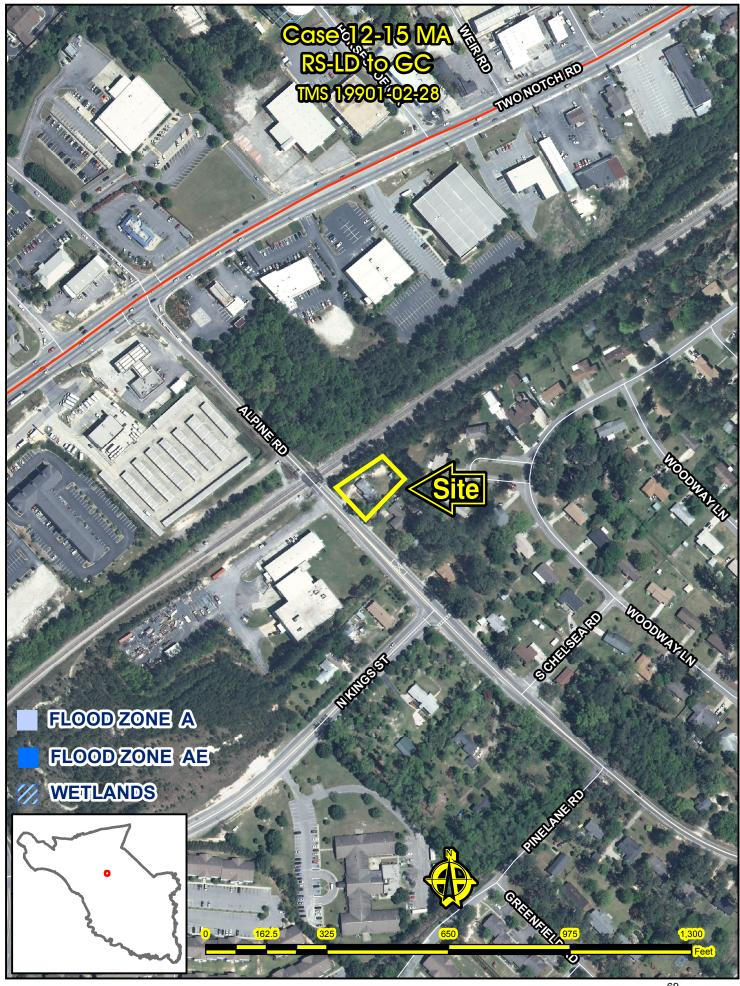
Auction Houses	P
Automotive Parts and Accessories Stores	P
Bakeries, Retail	P
Bars and Other Drinking Places	SR
Bicycle Sales and Repair	P
Boat and RV Dealers, New and Used	P
Book, Periodical, and Music Stores	P
Building Supply Sales with Outside	P
Storage	
Building Supply Sales without Outside	P
Storage	
Camera and Photographic Sales and	P
Service	
Candle Shops	P
Candy Stores (Confectionery, Nuts, Etc.)	P
Caterers, No On Site Consumption	P
Clothing, Shoe, and Accessories Stores	P
Coin, Stamp, or Similar Collectibles	P
Shops	
Computer and Software Stores	P
Convenience Stores (with Gasoline	P
Pumps)	
Convenience Stores (without Gasoline	P
Pumps)	
Cosmetics, Beauty Supplies, and	P
Perfume Stores	
Department, Variety or General	P
Merchandise Stores	
Direct Selling Establishments, Not	P
Otherwise Listed	
Drugstores, Pharmacies, with Drive-Thru	P
Drugstores, Pharmacies, without Drive-	P
Thru	
Electronic Shopping and Mail Order	P
Houses	
Fabric and Piece Goods Stores	P
Flea Markets, Indoor	P
Flea Markets, Outdoor	P
Floor Covering Stores	P
Florists	P
Food Service Contractors	Р
Food Stores, Specialty, Not Otherwise	P
Listed	

Formal Wear and Costume Rental	P
Fruit and Vegetable Markets	P
Furniture and Home Furnishings	P
Garden Centers, Farm Supplies, or Retail Nurseries	P
Gift, Novelty, Souvenir, or Card Shops	P
Grocery/Food Stores (Not Including Convenience Stores)	P
Hardware Stores	P
Health and Personal Care Stores, Not Otherwise Listed	P
Hobby, Toy, and Game Stores	P
Home Centers	P
Home Furnishing Stores, Not Otherwise Listed	Р
Jewelry, Luggage, and Leather Goods (May Include Repair)	P
Liquor Stores	P
Manufactured Home Sales	SR
Meat Markets	P
Miscellaneous Retail Sales – Where Not Listed Elsewhere, and Where All Sales and Services are Conducted within an Enclosed Building	Р
Motor Vehicle Sales – Car and Truck – New and Used	P
Motorcycle Dealers, New and Used	P
Musical Instrument and Supplies Stores (May Include Instrument Repair)	P
News Dealers and Newsstands	P
Office Supplies and Stationery Stores	P
Optical Goods Stores	P
Outdoor Power Equipment Stores	P
Paint, Wallpaper, and Window Treatment Sales	P
Pawnshops	P
Pet and Pet Supplies Stores	P
Record, Video Tape, and Disc Stores	P
Restaurants, Cafeterias	P
Restaurants, Full Service (Dine-In Only) Restaurants, Limited Service (Delivery, Carry Out)	P P

Restaurants, Limited Service (Drive-Thru) Restaurants, Snack and Nonalcoholic Beverage Stores Service Stations, Gasoline Sporting Goods Stores Television, Radio or Electronic Sales Tire Sales Tobacco Stores P Touck Stops Used Merchandise Stores P Video Tape and Disc Rental Warehouse Clubs and Superstores P Wholesale Trade Apparel, Piece Goods, and Notions Beer/Wine/Distilled Alcoholic Beverages Books, Periodicals, and Newspapers P Drugs and Druggists' Sundries SR Electrical Goods Flowers, Nursery Stock, and Florist Supplies Furniture and Home Furnishings Groceries and Related Products P Hardware Jewelry, Watches, Precious Stones P Lumber and Other Construction Materials Machinery, Equipment and Supplies Market Showrooms (Furniture, Apparel, Etc.) Motor Vehicles, New Parts and Supplies Motor Vehicles, Tires and Tubes Nondurable Goods, Not Otherwise Listed Paints and Varnishes P Plumbing & Heating Equipment and Supplies P Professional and Commercial Equipment and Supplies		
Restaurants, Snack and Nonalcoholic Beverage Stores Service Stations, Gasoline Sporting Goods Stores Perfelevision, Radio or Electronic Sales Pire Sales Probacco Stores Perfuck Stops Pused Merchandise Stores Povideo Tape and Disc Rental Power Beer/Wine/Distilled Alcoholic Beverages Books, Periodicals, and Newspapers Porugs and Druggists' Sundries Powers, Nursery Stock, and Florist Supplies Pumber and Home Furnishings Pewelry, Watches, Precious Stones Pewelry, Watches, Precious Stones Pewelry, Watches, Precious Stones Pett.) Market Showrooms (Furniture, Apparel, Etc.) Motor Vehicles, New Parts and Supplies Nondurable Goods, Not Otherwise Supplies Professional and Commercial Equipment and Supplies		P
Service Stations, Gasoline Sporting Goods Stores P Television, Radio or Electronic Sales Tire Sales P Tobacco Stores P Tuck Stops Used Merchandise Stores P Warehouse Clubs and Superstores P Wholesale Trade Apparel, Piece Goods, and Notions Beer/Wine/Distilled Alcoholic Beverages Books, Periodicals, and Newspapers P Drugs and Druggists' Sundries SR Burable Goods, Not Otherwise Listed Electrical Goods Flowers, Nursery Stock, and Florist Supplies Furniture and Home Furnishings Groceries and Related Products P Hardware Jewelry, Watches, Precious Stones P Lumber and Other Construction Materials Machinery, Equipment and Supplies Market Showrooms (Furniture, Apparel, Etc.) Motor Vehicles, New Parts and Supplies SR Nondurable Goods, Not Otherwise Listed Paints and Varnishes P Plumbing & Heating Equipment and Supplies SR Professional and Commercial Equipment and Supplies SR	Restaurants, Snack and Nonalcoholic	P
Sporting Goods Stores Television, Radio or Electronic Sales Tire Sales Tobacco Stores P Truck Stops Used Merchandise Stores Video Tape and Disc Rental P Warehouse Clubs and Superstores P Wholesale Trade Apparel, Piece Goods, and Notions Beer/Wine/Distilled Alcoholic Beverages Books, Periodicals, and Newspapers P Drugs and Druggists' Sundries SR Burable Goods, Not Otherwise Listed Electrical Goods Flowers, Nursery Stock, and Florist Supplies Furniture and Home Furnishings Groceries and Related Products P Hardware Jewelry, Watches, Precious Stones P Lumber and Other Construction Materials Machinery, Equipment and Supplies Market Showrooms (Furniture, Apparel, Etc.) Motor Vehicles, New Parts and Supplies SR Nondurable Goods, Not Otherwise Listed Paints and Varnishes SR Paper and Paper Products P Plumbing & Heating Equipment and Supplies SR Professional and Commercial Equipment and Supplies SR Professional and Commercial Equipment and Supplies		D
Television, Radio or Electronic Sales Tire Sales Tobacco Stores Tobacco Stores P Truck Stops Used Merchandise Stores Video Tape and Disc Rental P Warehouse Clubs and Superstores P Wholesale Trade Apparel, Piece Goods, and Notions Beer/Wine/Distilled Alcoholic Beverages Books, Periodicals, and Newspapers P Drugs and Druggists' Sundries SR Durable Goods, Not Otherwise Listed Electrical Goods Flowers, Nursery Stock, and Florist Supplies Furniture and Home Furnishings Groceries and Related Products P Hardware P Jewelry, Watches, Precious Stones P Lumber and Other Construction Materials Machinery, Equipment and Supplies Market Showrooms (Furniture, Apparel, Etc.) Motor Vehicles, New Parts and Supplies Nondurable Goods, Not Otherwise Listed Paints and Varnishes P Plumbing & Heating Equipment and Supplies SR Professional and Commercial Equipment and Supplies SR Professional and Commercial Equipment P P		
Tire Sales Tobacco Stores P Tobacco Stores P Truck Stops Used Merchandise Stores Video Tape and Disc Rental P Warehouse Clubs and Superstores P Wholesale Trade Apparel, Piece Goods, and Notions Beer/Wine/Distilled Alcoholic Beverages Books, Periodicals, and Newspapers P Drugs and Druggists' Sundries SR Durable Goods, Not Otherwise Listed Electrical Goods Flowers, Nursery Stock, and Florist Supplies Furniture and Home Furnishings Groceries and Related Products P Hardware P Jewelry, Watches, Precious Stones P Lumber and Other Construction Materials Machinery, Equipment and Supplies Market Showrooms (Furniture, Apparel, Etc.) Motor Vehicles, New Parts and Supplies Nondurable Goods, Not Otherwise Listed Paints and Varnishes P Plumbing & Heating Equipment and Supplies SR Professional and Commercial Equipment and Supplies SR Professional and Commercial Equipment and Supplies		
Tobacco Stores Truck Stops Used Merchandise Stores Video Tape and Disc Rental P Warehouse Clubs and Superstores P Wholesale Trade Apparel, Piece Goods, and Notions Beer/Wine/Distilled Alcoholic Beverages Books, Periodicals, and Newspapers P Drugs and Druggists' Sundries SR Durable Goods, Not Otherwise Listed Electrical Goods Flowers, Nursery Stock, and Florist Supplies Furniture and Home Furnishings Groceries and Related Products P Hardware P Jewelry, Watches, Precious Stones Lumber and Other Construction Materials Machinery, Equipment and Supplies Market Showrooms (Furniture, Apparel, Etc.) Motor Vehicles, New Parts and Supplies Motor Vehicles, Tires and Tubes Nondurable Goods, Not Otherwise Listed Paints and Varnishes P Plumbing & Heating Equipment and Supplies SR Professional and Commercial Equipment and Supplies P		
Truck Stops Used Merchandise Stores Video Tape and Disc Rental P Warehouse Clubs and Superstores P Wholesale Trade Apparel, Piece Goods, and Notions Beer/Wine/Distilled Alcoholic Beverages Books, Periodicals, and Newspapers P Drugs and Druggists' Sundries SR Durable Goods, Not Otherwise Listed Electrical Goods Flowers, Nursery Stock, and Florist Supplies Furniture and Home Furnishings Groceries and Related Products P Hardware P Jewelry, Watches, Precious Stones Lumber and Other Construction Materials SR Machinery, Equipment and Supplies Market Showrooms (Furniture, Apparel, Etc.) Motor Vehicles, New Parts and Supplies Nondurable Goods, Not Otherwise Listed Paints and Varnishes P Plumbing & Heating Equipment and Supplies SR Professional and Commercial Equipment and Supplies SR Professional and Commercial Equipment and Supplies SR		
Used Merchandise Stores Video Tape and Disc Rental Warehouse Clubs and Superstores P Wholesale Trade Apparel, Piece Goods, and Notions Beer/Wine/Distilled Alcoholic Beverages Books, Periodicals, and Newspapers P Drugs and Druggists' Sundries SR Durable Goods, Not Otherwise Listed Electrical Goods Flowers, Nursery Stock, and Florist Supplies Furniture and Home Furnishings Groceries and Related Products P Hardware P Jewelry, Watches, Precious Stones Lumber and Other Construction Materials SR Machinery, Equipment and Supplies Market Showrooms (Furniture, Apparel, Etc.) Motor Vehicles, New Parts and Supplies SR Motor Vehicles, Tires and Tubes SR Nondurable Goods, Not Otherwise Listed Paints and Varnishes P Plumbing & Heating Equipment and Supplies SR Professional and Commercial Equipment and Supplies SR		
Video Tape and Disc Rental P Warehouse Clubs and Superstores P Wholesale Trade P Apparel, Piece Goods, and Notions P Beer/Wine/Distilled Alcoholic SR Beverages Sooks, Periodicals, and Newspapers P Drugs and Druggists' Sundries SR Durable Goods, Not Otherwise Listed SR Electrical Goods SR Flowers, Nursery Stock, and Florist P Supplies SR Furniture and Home Furnishings SR Groceries and Related Products P Hardware P Jewelry, Watches, Precious Stones P Lumber and Other Construction Materials SR Machinery, Equipment and Supplies SR Market Showrooms (Furniture, Apparel, Etc.) SR Motor Vehicles, New Parts and Supplies SR Nondurable Goods, Not Otherwise Listed SR Paints and Varnishes SR Paper and Paper Products P Plumbing & Heating Equipment and Supplies SR Professional and Commercial Equipment and Supplies SR	-	
Warehouse Clubs and Superstores Wholesale Trade Apparel, Piece Goods, and Notions Beer/Wine/Distilled Alcoholic Beverages Books, Periodicals, and Newspapers Purugs and Druggists' Sundries SR Durable Goods, Not Otherwise Listed Electrical Goods Flowers, Nursery Stock, and Florist Supplies Furniture and Home Furnishings SR Groceries and Related Products Furnidare Purugher, Watches, Precious Stones Pumber and Other Construction Materials Machinery, Equipment and Supplies Market Showrooms (Furniture, Apparel, Etc.) Motor Vehicles, New Parts and Supplies Nondurable Goods, Not Otherwise Listed Paints and Varnishes Paper and Paper Products Professional and Commercial Equipment and Supplies Professional and Commercial Equipment and Supplies		
Wholesale TradeApparel, Piece Goods, and NotionsPBeer/Wine/Distilled Alcoholic BeveragesSRBooks, Periodicals, and NewspapersPDrugs and Druggists' SundriesSRDurable Goods, Not Otherwise ListedSRElectrical GoodsSRFlowers, Nursery Stock, and Florist SuppliesPFurniture and Home FurnishingsSRGroceries and Related ProductsPHardwarePJewelry, Watches, Precious StonesPLumber and Other Construction MaterialsSRMachinery, Equipment and SuppliesSRMarket Showrooms (Furniture, Apparel, Etc.)SRMotor Vehicles, New Parts and SuppliesSRNondurable Goods, Not Otherwise ListedSRPaints and VarnishesSRPaper and Paper ProductsPPlumbing & Heating Equipment and SuppliesSRProfessional and Commercial Equipment and SuppliesP	-	
Beer/Wine/Distilled Alcoholic Beverages Books, Periodicals, and Newspapers P Drugs and Druggists' Sundries SR Durable Goods, Not Otherwise Listed Electrical Goods Flowers, Nursery Stock, and Florist Supplies Furniture and Home Furnishings SR Groceries and Related Products P Hardware P Jewelry, Watches, Precious Stones P Lumber and Other Construction Materials Machinery, Equipment and Supplies SR Market Showrooms (Furniture, Apparel, Etc.) Motor Vehicles, New Parts and Supplies Motor Vehicles, Tires and Tubes Nondurable Goods, Not Otherwise Listed Paints and Varnishes P Plumbing & Heating Equipment and Supplies SR Professional and Commercial Equipment and Supplies	1	
Beer/Wine/Distilled Alcoholic Beverages Books, Periodicals, and Newspapers P Drugs and Druggists' Sundries SR Durable Goods, Not Otherwise Listed Electrical Goods Flowers, Nursery Stock, and Florist Supplies Furniture and Home Furnishings SR Groceries and Related Products P Hardware P Jewelry, Watches, Precious Stones P Lumber and Other Construction Materials Machinery, Equipment and Supplies SR Market Showrooms (Furniture, Apparel, Etc.) Motor Vehicles, New Parts and Supplies Motor Vehicles, Tires and Tubes Nondurable Goods, Not Otherwise Listed Paints and Varnishes P Plumbing & Heating Equipment and Supplies SR Professional and Commercial Equipment and Supplies	Apparel, Piece Goods, and Notions	P
Beverages Books, Periodicals, and Newspapers P Drugs and Druggists' Sundries SR Durable Goods, Not Otherwise Listed Electrical Goods Flowers, Nursery Stock, and Florist Supplies Furniture and Home Furnishings SR Groceries and Related Products P Hardware P Jewelry, Watches, Precious Stones Lumber and Other Construction Materials SR Machinery, Equipment and Supplies SR Market Showrooms (Furniture, Apparel, Etc.) Motor Vehicles, New Parts and Supplies SR Motor Vehicles, Tires and Tubes Nondurable Goods, Not Otherwise Listed Paints and Varnishes P Paper and Paper Products P Plumbing & Heating Equipment and Supplies SR Professional and Commercial Equipment and Supplies	11	
Books, Periodicals, and Newspapers Drugs and Druggists' Sundries Durable Goods, Not Otherwise Listed Electrical Goods Flowers, Nursery Stock, and Florist Supplies Furniture and Home Furnishings Groceries and Related Products P Hardware P Jewelry, Watches, Precious Stones P Lumber and Other Construction Materials Machinery, Equipment and Supplies Market Showrooms (Furniture, Apparel, Etc.) Motor Vehicles, New Parts and Supplies Motor Vehicles, Tires and Tubes Nondurable Goods, Not Otherwise Listed Paints and Varnishes P Plumbing & Heating Equipment and Supplies R Professional and Commercial Equipment and Supplies R Professional and Commercial Equipment and Supplies		
Durable Goods, Not Otherwise Listed Electrical Goods Flowers, Nursery Stock, and Florist Supplies Furniture and Home Furnishings Groceries and Related Products Hardware P Jewelry, Watches, Precious Stones P Lumber and Other Construction Materials Machinery, Equipment and Supplies Market Showrooms (Furniture, Apparel, Etc.) Motor Vehicles, New Parts and Supplies Motor Vehicles, Tires and Tubes Nondurable Goods, Not Otherwise Listed Paints and Varnishes P Pumbing & Heating Equipment and Supplies SR Professional and Commercial Equipment and Supplies		P
Electrical Goods Flowers, Nursery Stock, and Florist Supplies Furniture and Home Furnishings Groceries and Related Products P Hardware P Jewelry, Watches, Precious Stones P Lumber and Other Construction Materials Machinery, Equipment and Supplies SR Market Showrooms (Furniture, Apparel, Etc.) Motor Vehicles, New Parts and Supplies SR Motor Vehicles, Tires and Tubes SR Nondurable Goods, Not Otherwise Listed Paints and Varnishes Paper and Paper Products Plumbing & Heating Equipment and Supplies SR Professional and Commercial Equipment and Supplies	Drugs and Druggists' Sundries	SR
Flowers, Nursery Stock, and Florist Supplies Furniture and Home Furnishings SR Groceries and Related Products Hardware Jewelry, Watches, Precious Stones Lumber and Other Construction Materials Machinery, Equipment and Supplies Market Showrooms (Furniture, Apparel, Etc.) Motor Vehicles, New Parts and Supplies Motor Vehicles, Tires and Tubes Nondurable Goods, Not Otherwise Listed Paints and Varnishes Paper and Paper Products Plumbing & Heating Equipment and Supplies Professional and Commercial Equipment and Supplies	Durable Goods, Not Otherwise Listed	SR
Furniture and Home Furnishings Groceries and Related Products Hardware P Jewelry, Watches, Precious Stones Lumber and Other Construction Materials Machinery, Equipment and Supplies Market Showrooms (Furniture, Apparel, Etc.) Motor Vehicles, New Parts and Supplies SR Motor Vehicles, Tires and Tubes Nondurable Goods, Not Otherwise Listed Paints and Varnishes Paper and Paper Products Plumbing & Heating Equipment and Supplies Professional and Commercial Equipment and Supplies	Electrical Goods	SR
Furniture and Home Furnishings Groceries and Related Products Hardware P Jewelry, Watches, Precious Stones Lumber and Other Construction Materials Machinery, Equipment and Supplies Market Showrooms (Furniture, Apparel, Etc.) Motor Vehicles, New Parts and Supplies SR Motor Vehicles, Tires and Tubes Nondurable Goods, Not Otherwise Listed Paints and Varnishes Paper and Paper Products Pumbing & Heating Equipment and Supplies R Professional and Commercial Equipment and Supplies	, ,	P
Hardware P Jewelry, Watches, Precious Stones P Lumber and Other Construction Materials SR Machinery, Equipment and Supplies SR Market Showrooms (Furniture, Apparel, Etc.) Motor Vehicles, New Parts and Supplies SR Motor Vehicles, Tires and Tubes SR Nondurable Goods, Not Otherwise SR Listed Paints and Varnishes SR Paper and Paper Products Plumbing & Heating Equipment and Supplies SR Professional and Commercial Equipment and Supplies		SR
Jewelry, Watches, Precious Stones P Lumber and Other Construction Materials SR Machinery, Equipment and Supplies SR Market Showrooms (Furniture, Apparel, Etc.) Motor Vehicles, New Parts and Supplies SR Motor Vehicles, Tires and Tubes SR Nondurable Goods, Not Otherwise SR Listed Paints and Varnishes SR Paper and Paper Products Plumbing & Heating Equipment and Supplies SR Professional and Commercial Equipment and Supplies	Groceries and Related Products	P
Lumber and Other Construction Materials SR Machinery, Equipment and Supplies SR Market Showrooms (Furniture, Apparel, Etc.) Motor Vehicles, New Parts and Supplies SR Motor Vehicles, Tires and Tubes SR Nondurable Goods, Not Otherwise SR Listed Paints and Varnishes SR Paper and Paper Products Plumbing & Heating Equipment and Supplies SR Professional and Commercial Equipment and Supplies	Hardware	P
Machinery, Equipment and Supplies Market Showrooms (Furniture, Apparel, Etc.) Motor Vehicles, New Parts and Supplies Motor Vehicles, Tires and Tubes SR Nondurable Goods, Not Otherwise Listed Paints and Varnishes Paper and Paper Products Plumbing & Heating Equipment and Supplies Professional and Commercial Equipment and Supplies	Jewelry, Watches, Precious Stones	P
Market Showrooms (Furniture, Apparel, Etc.) Motor Vehicles, New Parts and Supplies SR Motor Vehicles, Tires and Tubes SR Nondurable Goods, Not Otherwise SR Listed Paints and Varnishes SR Paper and Paper Products Plumbing & Heating Equipment and Supplies SR Professional and Commercial Equipment and Supplies	Lumber and Other Construction Materials	SR
Etc.) Motor Vehicles, New Parts and Supplies SR Motor Vehicles, Tires and Tubes SR Nondurable Goods, Not Otherwise SR Listed Paints and Varnishes SR Paper and Paper Products Plumbing & Heating Equipment and Supplies SR Professional and Commercial Equipment and Supplies	Machinery, Equipment and Supplies	SR
Motor Vehicles, Tires and Tubes Nondurable Goods, Not Otherwise Listed Paints and Varnishes Paper and Paper Products Plumbing & Heating Equipment and Supplies Professional and Commercial Equipment and Supplies		SR
Motor Vehicles, Tires and Tubes Nondurable Goods, Not Otherwise Listed Paints and Varnishes Paper and Paper Products Plumbing & Heating Equipment and Supplies Professional and Commercial Equipment and Supplies	· · · · · · · · · · · · · · · · · · ·	SR
Listed Paints and Varnishes SR Paper and Paper Products Plumbing & Heating Equipment and Supplies Professional and Commercial Equipment and Supplies		SR
Paper and Paper Products Plumbing & Heating Equipment and Supplies Professional and Commercial Equipment and Supplies P	· ·	SR
Plumbing & Heating Equipment and Supplies SR Professional and Commercial Equipment P and Supplies	Paints and Varnishes	SR
Professional and Commercial Equipment and Supplies	Paper and Paper Products	P
and Supplies	Plumbing & Heating Equipment and Supplies	SR
		P
Sporting and Recreational Goods and P	Sporting and Recreational Goods and	P

Supplies (Except Sporting Firearms and	
Ammunition)	
Sporting Firearms and Ammunition	SR
Tobacco and Tobacco Products	SR
Toys and Hobby Goods and Supplies	Р
Transportation, Information,	
Warehousing, Waste Management, and	
<u>Utilities</u>	
Bus Facilities, Interurban	P
Bus Facilities, Urban	P
Charter Bus Industry	P
Courier Services, Substations	P
Limousine Services	P
Radio and Television Broadcasting	P
Facilities (Except Towers)	
Radio, Television, and Other Similar	SE
Transmitting Towers	
Scenic and Sightseeing Transportation	P
Taxi Service Terminals	P
Truck Transportation Facilities	
Utility Company Offices	P
Utility Service Facilities (No Outside	P
Storage)	
Warehouses (General Storage, Enclosed,	SR
Not Including Storage of Any	
Hazardous Materials or Waste as	
Determined by Any Agency of the	
Federal, State or Local Government)	
Warehouses, Self-Storage	SR
Warehouses, Self-Storage	SR
Bakeries, Manufacturing	P
Computer, Appliance, and Electronic	P
Products	
Medical Equipment and Supplies	P
Printing and Publishing	P
Signs	P
Sexually Oriented Businesses	SR
Buildings, High Rise, 4 or 5 Stories	SR
Buildings, High Rise, 6 or More Stories	SE






CASE 12-15 MA From RS-LD to GC

TMS# 19901-02-28

Alpine Road





STATE OF SOUTH CAROLINA COUNTY COUNCIL FOR RICHLAND COUNTY ORDINANCE NO. 12- HR

AN ORDINANCE AMENDING THE RICHLAND COUNTY CODE OF ORDINANCES, CHAPTER 26, LAND DEVELOPMENT; ARTICLE VII, GENERAL DEVELOPMENT, SITE, AND PERFORMANCE STANDARDS; SECTION 26-175, ACCESS; SO AS TO DELETE THE REQUIREMENT OF AN ENCROACHMENT PERMIT.

Pursuant to the authority granted by the Constitution and the General Assembly of the State of South Carolina, BE IT ENACTED BY THE RICHLAND COUNTY COUNCIL:

<u>SECTION I.</u> The Richland County Code of Ordinances; Chapter 26, Land Development; Article VII, General Development, Site, and Performance Standards; Section 26-175, Access; is hereby amended to read as follows:

Sec. 26-175. Access.

- (a) General. The standards contained in this section are designed to ensure that access to development in the unincorporated parts of Richland County does not impair the public safety and are the minimum necessary to provide safe access to the adjacent property for both pedestrians and vehicles. All proposed vehicle access points connecting to a public road shall conform to the provisions of this section.
- (b) Encroachment permit. For projects located on a roadway within the State Highway Network, the Planning Department shall not issue a land development permit, or a final subdivision plat, until SCDOT provides a copy of the approved SCDOT Encroachment Permit. For projects located on a roadway maintained by the County, the Planning Department shall not issue a land development permit, or a bonded or final subdivision plat, until the Department of Public Works provides a copy of the approved County Encroachment Permit.
- (be) Driveway standards. All driveways shall be constructed in conformance with the standards described below, and with the applicable portions of Section 181 (c), regarding visibility at intersections. The term "Land Use Example" is only illustrative of the relative size of proposed projects and is not intended to be an exclusive list.

TABLE 26 - VII-4 DRIVEWAY INSTALLATION STANDARDS

Land Use Example	Driveway Classification	Projected Trips	Min. Width (ft)	Min. Radius Return (ft)
1 or 2 Family Residence	Low Volume	1-20 AADTs or 1-5 peak hour trips	10 - 24	15
Subdivisions,	Medium	6 – 100 peak	24 – 40 *	30 - 40

Apartments, or small	Volume	hour trips		
commercial				
Convenience	High	101+ peak	Determined by	Determined
stores, gas	Volume	hour trips	TIA	by TIA
stations or				
shopping				
centers				

^{*} A 40-ft driveway is usually marked with two 12-ft wide right & left exit lanes and one 16-ft wide entrance lane. If a median divider is used at the entrance, the driveway width must be increased by the width of the median.

(cd) Access Point Separation Standards.

(1) The access separation standards provided below apply to all public roads, except those inside a subdivision or other development project.

TABLE 26-VII-5 ACCESS POINT SEPARATION STANDARDS

Posted Speed Limit (mph)	Minimum Access Point Spacing (ft)* on roadways >2000 AADTs or Access Points Generating > 50 peak hour trips	Minimum Access Point Spacing (ft)* On Roadways with AADTs < 2000
30	160	75
35	220	125
40	275	175
45	325	225
50 >	400	275

^{*} Measured from the near edge of driveways

In addition to the requirements describe above, the Fire Marshal may require a secondary access point to any development project.

- (2) Major land development and major subdivisions. All proposed parcels, including outparcels, shall be depicted in the preliminary development plan documents and access to such parcels shall be limited to internal points within the project. Access may be limited to a "Right-In, Right-Out" configuration, as may be deemed necessary.
- (3) Shared access. The Planning department, with the consent of the Public Works department, may require shared access agreements among adjacent parcels, and/or installation of marginal access roads, as well as consolidation of existing access points, as may be deemed necessary.

- (4) Medians. The Planning department, with the consent of the Public Works department, may require installation of raised medians by the applicant as may be necessary to protect safe vehicular and pedestrian access to adjacent property.
- (5) Change of land use. When there is a proposed land use change on a developed site that affects the amount, type, or intensity of traffic activity, the Planning department, with the consent of the Public Works department, shall require written documentation from SCDOT regarding the adequacy of the existing access point to safely accommodate the traffic generated by the project prior to issuing a development permit.
- Exceptions. The Planning department, with the consent of SCDOT or the Public (de) Works department, may reduce the requirements described above, provided the applicant can demonstrate that all physically possible alternative development plans have been considered in an attempt to conform to the requirements and that any hardship to compliance is not the result of self-imposed actions, including, but not limited to, the purchase of the subject parcel, the topography of the site, and/or the geometry of the roadway.

SECTION II. Severability. If any section, subsection, or clause of this ordinance shall be deemed to be unconstitutional or otherwise invalid, the validity of the remaining sections, subsections, and clauses shall not be affected thereby.

SECTION III. Conflicting Ordinances Repealed. All ordinances or parts of ordinances in conflict with the provisions of this ordinance are hereby repealed.

SECTION IV	Effective Date	This ordinan	ice shall be a	enforced from	and after	2012

SECTION IV. Effect	ive Date. This ordinance	e shall be enforced from and after	, 20
		RICHLAND COUNTY COUNCIL	
		BY: Kelvin E. Washington, Sr., Chair	
ATTEST THIS THE	DAY		
OF	, 2012		
Michelle Onley Clerk of Council			
Public Hearing: First Reading:	March 27, 2012 (tental March 27, 2012 (tental	•	

Second Reading: Third Reading:

73

STATE OF SOUTH CAROLINA COUNTY COUNCIL FOR RICHLAND COUNTY ORDINANCE NO. ____12HR

AN ORDINANCE AMENDING THE RICHLAND COUNTY CODE OF ORDINANCES, CHAPTER 26, LAND DEVELOPMENT; ARTICLE VII, GENERAL DEVELOPMENT, SITE, AND PERFORMANCE STANDARDS; SECTION 26-179, PEDESTRIAN, BICYCLE, AND TRANSIT AMENITIES; SUBSECTION (A), SIDEWALKS AND OTHER PEDESTRIAN AMENITIES; PARAGRAPH (4), EXEMPTIONS; SO AS TO ADD THE PUBLIC WORKS DEPARTMENT AS AN ENTITY THAT CAN DENY SIDEWALKS WITHIN THEIR RIGHT-OF-WAY.

Pursuant to the authority granted by the Constitution and the General Assembly of the State of South Carolina, BE IT ENACTED BY THE COUNTY COUNCIL FOR RICHLAND COUNTY:

<u>SECTION I.</u> The Richland County Code of Ordinances, Chapter 26, Land Development; Article VII, General Development, Site, and Performance Standards; Section 26-179, Pedestrian, Bicycle, and Transit Amenities; Subsection (a), Sidewalks and Other Pedestrian Amenities; Paragraph (4), Exemptions; is hereby amended to read as follows:

(4) Exemptions. If the South Carolina Department of Transportation (SCDOT) or the Richland County Public Works Department denies sidewalks within their right-of-way due to the lack of connectivity, a written determination letter must be received by the Planning Department prior to the approval of preliminary plans or major land development. Any unusual existing site conditions that would create a safety hazard should also be identified by the engineer of record during the preliminary plan submittal. The County Engineer, in conjunction with the Planning Director, will make a final determination of exemption from the sidewalk requirement.

<u>SECTION II.</u> <u>Severability</u>. If any section, subsection, or clause of this ordinance shall be deemed to be unconstitutional or otherwise invalid, the validity of the remaining sections, subsections, and clauses shall not be affected thereby.

<u>SECTION III.</u> <u>Conflicting Ordinances Repealed.</u> All ordinances or parts of ordinances in conflict with the provisions of this ordinance are hereby repealed.

SECTION IV. Effective Date. This ordinance shall be effective from and after , 2012.

RICHLAND COUNTY COUNCIL

BY:				
	Kelvin E.	Washington,	Sr.,	Chair

ATTEST THIS THE DAY
OF, 2012
Michelle M. Onley
Clerk of Council
RICHLAND COUNTY ATTORNEY'S OFFICE
Approved As To LEGAL Form Only No Opinion Rendered As To Content
Public Hearing:
First Reading:
Second Reading:

Third Reading:

STATE OF SOUTH CAROLINA COUNTY COUNCIL FOR RICHLAND COUNTY ORDINANCE NO. ____12HR

AN ORDINANCE AMENDING THE RICHLAND COUNTY CODE OF ORDINANCES, CHAPTER 26, LAND DEVELOPMENT; ARTICLE VII, GENERAL DEVELOPMENT, SITE, AND PERFORMANCE STANDARDS; SECTION 26-177, LIGHTING STANDARDS; SUBSECTION (B), STANDARDS; PARAGRAPH (1), REQUIREMENTS FOR ALL ZONING CATEGORIES AND APPLICATIONS; SUBPARAGRAPH H.; SO AS TO ALLOW BLACK POLES.

Pursuant to the authority granted by the Constitution and the General Assembly of the State of South Carolina, BE IT ENACTED BY THE COUNTY COUNCIL FOR RICHLAND COUNTY:

SECTION I. The Richland County Code of Ordinances, Chapter 26, Land Development; Article VII, General Development, Site, and Performance Standards; Section 26-177, Lighting Standards; Subsection (b), Standards; Paragraph (1), Requirements for All Zoning Categories and Applications; Subparagraph h.; is hereby amended to read as follows:

h. All poles must be silver, or grey, or black, or a similar color. Black or brown poles are prohibited; provided, however, nNew poles proposed to be located within an approved development that is at least seventy-five percent (75%) developed may be of the same color as the majority of the existing poles. In addition, historic structures and/or historic sites may use traditional pole colors.

<u>SECTION II.</u> <u>Severability</u>. If any section, subsection, or clause of this ordinance shall be deemed to be unconstitutional or otherwise invalid, the validity of the remaining sections, subsections, and clauses shall not be affected thereby.

<u>SECTION III.</u> <u>Conflicting Ordinances Repealed</u>. All ordinances or parts of ordinances in conflict with the provisions of this ordinance are hereby repealed.

SECTION IV.	Effective Date, 2012.	This	ordinance	shall	be	effective	from	and	after
			RIC	HLAN	D C	OUNTY C	OUNC	IL	
			BY:			gston, Cha	 ir		

ATTEST THIS THE DAY
OF, 2012
Michelle M. Onley
Clerk of Council
RICHLAND COUNTY ATTORNEY'S OFFICE
Approved As To LEGAL Form Only
No Opinion Rendered As To Content
Public Hearing:
First Reading:
Second Reading:
Third Reading:

STATE OF SOUTH CAROLINA COUNTY COUNCIL FOR RICHLAND COUNTY ORDINANCE NO. ____-12HR

AN ORDINANCE AMENDING THE RICHLAND COUNTY CODE OF ORDINANCES, CHAPTER 26, LAND DEVELOPMENT; ARTICLE V, ZONING DISTRICTS AND DISTRICT STANDARDS; SECTION 26-99, M-1 LIGHT INDUSTRIAL DISTRICT; SUBSECTION (C), DEVELOPMENT STANDARDS; PARAGRAPH (7), PARKING/LOADING STANDARDS; SO AS TO ALLOW PARKING WITHIN THE REQUIRED SETBACKS.

Pursuant to the authority granted by the Constitution and the General Assembly of the State of South Carolina, BE IT ENACTED BY THE COUNTY COUNCIL FOR RICHLAND COUNTY:

SECTION I. The Richland County Code of Ordinances, Chapter 26, Land Development; Article V, Zoning Districts and District Standards; Section 26-99, M-1 Light Industrial District; Subsection (c), Development Standards; Paragraph (7), Parking/Loading Standards; is hereby amended to read as follows:

Parking/loading standards: Parking and loading facilities shall be provided as (7) required by Section 26-173 and Section 26-174 of this chapter. No parking lots shall be permitted within any required setback.

SECTION II. Severability. If any section, subsection, or clause of this ordinance shall be deemed to be unconstitutional or otherwise invalid, the validity of the remaining sections, subsections, and clauses shall not be affected thereby.

SECTION III. Conflicting Ordinances Repealed. All ordinances or parts of ordinances in conflict with the provisions of this ordinance are hereby repealed.

SECTION IV. Effective Date. This ordinance sh 2012.	all be effective from and after
	RICHLAND COUNTY COUNCIL
	BY: Kelvin E. Washington, Sr., Chair
ATTEST THIS THE DAY	
OF, 2012	
Michelle M. Onley Clerk of Council	

RICHLAND COUNTY ATTORNEY'S OFFICE

Approved As To LEGAL Form Only No Opinion Rendered As To Content

Public Hearing: First Reading: Second Reading: Third Reading:

STATE OF SOUTH CAROLINA COUNTY COUNCIL FOR RICHLAND COUNTY ORDINANCE NO. 12— HR

AN ORDINANCE AMENDING THE RICHLAND COUNTY CODE OF ORDINANCES, CHAPTER 26, LAND DEVELOPMENT; ARTICLE V, ZONING DISTRICTS AND DISTRICT STANDARDS; SECTION 26-141, TABLE OF PERMITTED USES, PERMITTED USES WITH SPECIAL REQUIREMENTS, AND SPECIAL EXCEPTIONS; "RESIDENTIAL USES" OF TABLE 26-V-2.; AND ARTICLE VI, SUPPLEMENTAL USE STANDARDS; SECTION 26-151, PERMITTED USES WITH SPECIAL REQUIREMENTS; SO AS TO PERMIT "RADIO, TELEVISION, AND OTHER SIMILAR TRANSMITTING TOWERS" IN THE M-1 (LIGHT INDUSTRIAL DISTRICT), AS A SPECIAL EXCEPTION RATHER THAN WITH SPECIAL REQUIREMENTS.

Pursuant to the authority granted by the Constitution and the General Assembly of the State of South Carolina, BE IT ENACTED BY THE RICHLAND COUNTY COUNCIL:

<u>SECTION I.</u> The Richland County Code of Ordinances; Chapter 26, Land Development; Article V, Zoning Districts and District Standards; Section 26-141, Table of Permitted Uses, Permitted Uses with Special Requirements, and Special Exceptions; "Radio, Television, and Other Similar Transmitting Towers" of Table 26-V-2.; is hereby amended to read as follows:

(ORDINANCE CONTINUES ON NEXT PAGE)

Warehouses (General Storage, Enclosed,	SR S	SR	SR	SR	P	P F	
Not Including Storage of Any							
Hazardous Materials or Waste as							
Determined by Any Agency of the							
Federal, State or Local Government)							
Warehouses, Self-Storage		7.0	SR	SR	SR S	SR P)
Waste Collection, Hazardous						SE	E
Waste Collection, Other						F)
Warehouses, Self-Storage		7.0	SR	SR	SR S	SR P)
Waste Collection, Solid, Non-Hazardous						Ŧ	Р
Waste Treatment and Disposal,						SE	П
Wasta Treatment and Disnocal Non-						ų	٠
Hazardous							
Water Treatment Plants,					P]	P P	J
Non-Governmental, Public							

<u>SECTION II.</u> The Richland County Code of Ordinances; Chapter 26, Land Development; Article VI, Supplemental Use Standards; Section 26-151, Permitted Uses with Special Requirements; Subsection (b), Permitted Uses with Special Requirements Listed by Zoning District; Paragraph (60), Radio, Television, and Other Similar Transmitting Towers; is hereby deleted in its entirety and the remaining paragraphs are renumbered in appropriate chronological order.

<u>SECTION III.</u> The Richland County Code of Ordinances; Chapter 26, Land Development; Article VI, Supplemental Use Standards; Section 26-151, Permitted Uses with Special Requirements; Subsection (c), Standards; Paragraph (60), Radio, Television, and Other Similar Transmitting Towers; is hereby deleted in its entirety and the remaining paragraphs are renumbered in appropriate chronological order.

<u>SECTION IV.</u> The Richland County Code of Ordinances; Chapter 26, Land Development; Article VI, Supplemental Use Standards; Section 26-152, Special Exceptions; Subsection (c), Special Exceptions Listed by Zoning District; Paragraph (22), Radio, Television, and Telecommunications and Other Transmitting Towers; is hereby amended to read as follows:

(22) Radio, Television, and Telecommunications and other Transmitting Towers- (RU, OI, NC, RC, GC, M-1, LI, HI)

<u>SECTION V.</u> The Richland County Code of Ordinances; Chapter 26, Land Development; Article VI, Supplemental Use Standards; Section 26-152, Special Exceptions; Subsection (d), Standards; Paragraph (22), Radio, Television, and Telecommunications and Other Transmitting Towers; Subparagraph a.; is hereby amended to read as follows:

a. Use districts: Rural; Office and Institutional; Neighborhood Commercial; Rural Commercial; General Commercial; M-1 Light Industrial; LI Light Industrial; Heavy Industrial.

<u>SECTION VI.</u> <u>Severability</u>. If any section, subsection, or clause of this ordinance shall be deemed to be unconstitutional or otherwise invalid, the validity of the remaining sections, subsections, and clauses shall not be affected thereby.

<u>SECTION VII.</u> <u>Conflicting Ordinances Repealed</u>. All ordinances or parts of ordinances in conflict with the provisions of this ordinance are hereby repealed.

<u>SECTION VIII.</u> <u>Effective Date</u>. This ordinance shall be enforced from and after ________, 2012.

RICHLAND COUNTY COUNCIL
BY: Kelvin E. Washington, Sr., Chair

ATTEST THIS THI	E DAY		
OF	, 2012		
Michelle M. Onley Clerk of Council		_	
RICHLAND COUN	TTY ATTORNEY'S	S OFFICE	
Approved As To LE No Opinion Render	•		
Public Hearing: First Reading: Second Reading: Third Reading:	April 24, 2012 (to April 24, 2012 (to	,	

STATE OF SOUTH CAROLINA COUNTY COUNCIL FOR RICHLAND COUNTY ORDINANCE NO. –12HR

AN ORDINANCE AMENDING THE RICHLAND COUNTY CODE OF ORDINANCES, CHAPTER 26, LAND DEVELOPMENT; ARTICLE VI, SUPPLEMENTAL USE STANDARDS; SECTION 26-151, PERMITTED USES WITH SPECIAL REQUIREMENTS; SUBSECTION (C), STANDARDS; PARAGRAPH (68), SWIMMING POOLS; SO AS TO REQUIRE SWIMMING POOLS TO BE PROTECTED BY A BARRIER THAT COMPLIES WITH THE INTERNATIONAL BUILDING CODE.

Pursuant to the authority granted by the Constitution and the General Assembly of the State of South Carolina, BE IT ENACTED BY THE COUNTY COUNCIL FOR RICHLAND COUNTY:

SECTION I. The Richland County Code of Ordinances, Chapter 26, Land Development; Article VI, Supplemental Use Standards; Section 26-151, Permitted Uses with Special Requirements; Subsection (c), Standards; Paragraph (68), Swimming Pools; is hereby amended to read as follows:

(68) *Swimming pools.*

- a. Use districts: Traditional Recreation Open Space; Neighborhood Mixed Use; Rural; Rural Residential; Residential, Single-Family, Estate; Residential, Single-Family, Low Density; Residential, Single-Family, Medium Density; Residential, Single-Family, High Density; Manufactured Home Park; Residential, Multi-Family, Medium Density; Residential, Multi-Family, High Density; Office and Institutional; Neighborhood Commercial; Rural Commercial; General Commercial.
- b. Swimming pools shall be protected by a fence or equal enclosure barrier that complies with the requirements as set forth in the currently adopted International Building Codes, a minimum of four (4) feet in height, and equipped with a self-closing gate provided with hardware for permanent locking.
- c. No private residential swimming pool that is located in a residential district shall be operated as, or in conjunction with, a business, day care operation, bed and breakfast, or a home occupation.
- d. Pools shall be located so as to comply with the minimum setback requirements for accessory buildings.

<u>SECTION II.</u> <u>Severability</u> . If any section, subsection deemed to be unconstitutional or otherwise invalid, subsections, and clauses shall not be affected thereby.	
SECTION III. Conflicting Ordinances Repealed. A conflict with the provisions of this ordinance are hereby	
<u>SECTION IV.</u> <u>Effective Date</u> . This ordinance , 2012.	shall be effective from and after
RIC	CHLAND COUNTY COUNCIL
BY	: Kelvin E. Washington, Sr., Chair
	Kelvin E. Washington, Sr., Chair
ATTEST THIS THE DAY	
OF, 2012	
Michelle M. Onley Clerk of Council	
RICHLAND COUNTY ATTORNEY'S OFFICE	
Approved As To LEGAL Form Only No Opinion Rendered As To Content	
Public Hearing: First Reading: Second Reading: Third Reading:	

RICHLAND COUNTY GOVERNMENT



Planning and Development Services Department

INTERIM PLANNING DIRECTOR'S REPORT OF COUNCIL ACTIONS ZONING PUBLIC HEARING January 24, 2012 7:00 PM

Call to Order: Honorable Kelvin E. Washington, Sr., Chair

Additions/Deletions to the Agenda: None.

Map Amendments:

Case # 12-02 MA, E. Randall Mosteller, RU to GC (0.40 acres), TMS# 01511-01-07, 2140 Dutch Fork Road: The public hearing was opened, and no one spoke. The public hearing was closed. Council unanimously gave first reading approval to the map amendment ordinance. ACTION: PLANNING, CLERK OF COUNCIL

Case # 12-03 MA, Peter & Debra Giglotti/Novella Taylor, RU to NC (1.95 acres), TMS# 20281-01-33, 2233 Clemson Road: The public hearing was opened, and no one spoke. The public hearing was closed. Council unanimously gave first reading approval to the map amendment ordinance. ACTION: PLANNING, CLERK OF COUNCIL

Text Amendments:

An Ordinance amending Chapter 26, Land Development; Section 26-131; so as to correct referenced section numbers: The public hearing was opened, and no one spoke. The public hearing was closed. Council unanimously gave first reading approval to the text amendment ordinance. ACTION: PLANNING, CLERK OF COUNCIL

An Ordinance amending Chapter 26, Land Development; so as to permit "Group Homes (10 TO 15)" in the RU (Rural District), and RM-HD (Residential, Multi-family - High Density District), with special requirements; and in the NC (Neighborhood Commercial District), RC (Rural Commercial District), OI (Office and Institutional District) and GC (General Commercial District) as permitted uses: The public hearing was opened, and no one spoke. The public hearing was closed. Council denied first reading approval to the text amendment ordinance, and directed staff to present options on how to minimize the impact of group homes on residential neighborhoods. ACTION: PLANNING, CLERK OF COUNCIL

Other Business: None.

Adjournment: Council adjourned at 7:39 p.m.